Attachment 1 - Title 18 Amendments with Red Lines and Comments

June 6, 2017

Note to reader: The following proposed amendments are shown as <u>underlined</u> or strike-through text. The full content of each chapter is not included, which means that if changes are not shown in this document then they are not intended.

DRAFT AMENDMENTS TO TITLE 18 - ZONING

el	
Chapter 18.03 - DEFINITIONS	1
Chapter 18.05 - ZONING MAP AND DISTRICTS	3
Chapter 18.07 - USE AUTHORIZATION	E
Chapter 18.09 - DENSITY AND DIMENSIONS	. 13
Chapter 18.11 - PARKING	. 17
Chapter 18.13 - LANDSCAPING	. 17
Chapter 18.17 - SUPPLEMENTAL DEVELOPMENT STANDARDS	. 21
Chapter 18.51 - COMPREHENSIVE PLAN AND ZONING AMENDMENTS	. 25

Chapter 18.03 - DEFINITIONS

18.03.030 - Definitions for land uses.

For the purposes of this title, the following definitions shall apply:

"Food <u>carts/ food trucks / food</u> delivery business" means a business in which food is primarily prepared and sold from a vehicle <u>or trailer_rather than a site specific building</u>. Restaurants or fast food restaurants with <u>in a fixed authorized location permanent building</u> are not included in this definition. <u>Food carts are generally not allowed to conduct business within the public right-of-way and must be located on leased or owned property. For more information refer to zoning structure setbacks, uses allowed in the zone, and siting requirements at CMC Chapter 18.18 Site Plan Review.</u>

"Kennel / commercial/_boarding" (primary use) means any premises or building in which four or more dogs or cats at least four months of age kept commercially for board, propagation or sale. Facilities for kennels / boarding must be entirely indoors, unless otherwise approved with a Type III permit.

Kennel / boarding (incidental use) means any premises or building in which four or more dogs or cats at least four months of age are kept commercially for training or board. Propagation and sale of pets may not occur as an incidental use. Facilities for the boarding of animals may occupy no more than 30 percent of the gross floor area of the primary building and must be indoors. Excessive barking may be considered cause for revocation of permit in accordance with CMC Section 9.32.050 - Public disturbance noises.

"Video rental store" means an establishment engaged primarily in the business of renting video cassettes, DVD's and games.

18.03.040 - Definitions for development terms.

As used in this title:

"Developed/net acreage" means the total acreage of a land use development exclusive of open space and critical areas. Developed/net acreage includes infrastructure, storm drainage facilities and lots and access easements.

"Developer" means the applicant for the proposed land use or development proposal.

Commented [LH1]: Video rental stores are a thing of the past and should be removed.

Commented [SF2]: Net acreage is a more widely used term, although they are interchangeable. The use of the term "net" instead of "developed" is being proposed within the dimension tables.

"Development" within the area of special flood hazard means any manmade change to improved or unimproved real estate, including but not limited to buildings or other structures, mining, dredging, filling, grading, paving, excavation, or drilling operations, or storage of equipment or materials located within the area of special flood hazard.

"Lot" means a fractional part of divided lands having fixed boundaries, being of sufficient area and dimension to meet minimum zoning requirements for width and area. The term shall include parcels.

"Lot area" means the total square footage of a lot.

"Lot coverage" means the portion of a lot that is occupied by the principal and accessory buildings, including all projections except eaves, expressed as a percentage of the total lot area.

"Lot depth" means the horizontal distance from the midpoint of the front lot line to the midpoint of the rear lot line.

"Lot line" means the property line bounding a lot.

Lot Line, Front. "Front lot line" means, in the case of an interior lot, the lot line separating the lot from a street other than an alley, and in the case of a corner lot, the shortest lot line separating the lot from a street other than an alley. See

Lot Line, Rear. "Rear lot line" means a lot line which is opposite and most distant from the front lot line. In the case of an_triangular or irregular shaped lot_a line ten feet in length within the lot parallel to and at the maximum distancemost distant from the front lot line shall be considered the rear lot line for purposes of determining required setbacks. See Figures 18 03-6 and 18 03-8

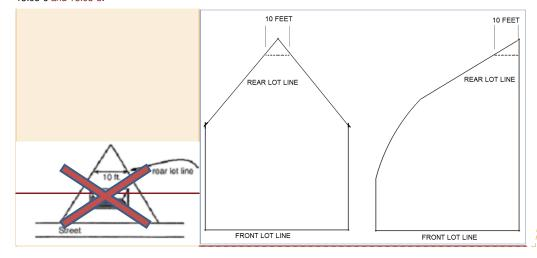


Figure 18.03-6 Rear Lot Line in the Case of a Triangularan Irregular Lot

Lot Line, Side. "Side lot line" means any lot line not a front or rear lot line.-See Figure 18.03-8.

"Lot width" means the horizontal distance between the side lot lines at the front of the building envelope.

Lot, Corner. "Corner lot" means a lot abutting on two intersecting streets other than an alley provided that the streets do not intersect at an angle greater than one hundred thirty-five degrees. See Figure 18.03-7.

Commented [LH3]: This figure should be repealed as it is too confusing.

Commented [SF4]: This figure should be repealed and replaced due to inconsistent elements of the figure (e.g. lot lines not at right angles).

Corner Lot	Enterior Lot		Corner Lot	
Interior Lot	Flag Lot	Through Lot	Interior Lot	
Corner Lot	Briterior Lot		Corner Lot	

Figure 18.03-7 Lot Configuration

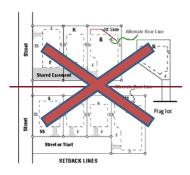


Figure 18.03-8 (1 of 2)

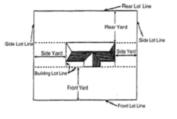


Figure 18.03-8 Yard and Lot Lines (2 of 2)

Chapter 18.05 - ZONING MAP AND DISTRICTS

Sections:

18.05.010 - Zoning maps administration.

A. This title shall consist of the text titled the "City of Camas Zoning Code," and that certain map or books of maps identified by the approving signatures of the mayor and the city clerk, and marked and designated as "The Zoning Map

Commented [LH5]: Repeal figure. This diagram is inconsistent with the definitions of lot front and side.

of the City of Camas," which map or book of maps shall be placed on file in the offices of the city clerk, county auditor, and other city departments. This title, and each and all of its terms and map details, is to be interpreted in light of the context of the book of maps in relationship to the comprehensive plan. In any conflict between the maps and the text of this code the text shall prevail.

- B. Zoning text and mapAamendments. Amendments may be proposed by city council or en its own motion, or may be proposed by the planning commission on its own motion, or such an amendment may be proposed by an applicant or city staff pursuant to CMC Chapter 18.55–51 Administration and Procedures Comprehensive Plan and Zoning Amendments.
- C. Administration and Procedures. A correct copy of each amendment to the text or to the map established by this title shall be maintained on file in the offices of the city clerk and the planning official.
- D. Site Specific Rezones. A site specific rezone involves an application of an owner of a specific parcel or set of contiguous parcels that does not require modification of the comprehensive plan. Site specific rezones are decided by the hearing officer after a public hearing. The criteria for reviewing and approving a site specific rezone are as follows:
 - The use or change in zoning requested shall be in conformity with the adopted comprehensive plan, the provisions
 of this title, and the public interest.
 - 2. The proposed zone change shall be compatible with the existing established development pattern of the surrounding area in terms of lot sizes, densities and uses.
- E. Timing and Responsibility for Updating Official Zoning Map. All amendments hereafter made to the zoning map by ordinance shall be shown on such map(s), and it shall be the responsibility of the planning official to keep the maps up to date at all times. Any amendments to the zoning map shall be made in accordance with the comprehensive plan map, as amended.

18.05.020 - Districts designated.

For the purposes of the Code, the city is divided into zoning districts designated as follows:

District	Symbol	Comprehensive
		Plan
		Designation
Residential 20,000	R 20	Single family Low
Residential 15,000	R-15	Single-family Low
Residential 12,000	R-12	Single-family Medium
Residential 10,000	R-10	Single-family Medium
Residential 7,500	R-7.5	Single-family Medium
Residential 6,000	R-6	Single-family High
Residential 5,000	R-5	Single-family High
Multifamily-10	MF-10	Multifamily Low
Multifamily-18	MF-18	Multifamily High
Multifamily-24	MF 24	Multifamily High
Multifamily Cottage	MF-C	Overlay
Neighborhood Commercial	NC	Commercial
Community Commercial	CC	Commercial
Regional Commercial	RC	Commercial
Mixed Use	MX	Commercial
Downtown Commercial	DC	Commercial
Light Industrial	LI	Industrial
Heavy Industrial	HI	Industrial
Business Park	BP	Industrial
Light Industrial/Business Park	LI/BP	Light Industrial/Business Park Industrial
Neighborhood Park	NP	Park
Special Use Park	SU	Park

Commented [LH6]: This designation was removed with the Comprehensive Plan update.

Commented [SF7]: Code publishing error. This was modified with comp plan update.

Open space/Green space	OS	Open space I Green space

18.05.030 - Boundary determination.

Unless otherwise specified or shown on the zoning map, district boundaries are lot lines or the centerlines of streets, alleys, railroad, and other rights-of-way:

- A. Where boundaries are other than lot lines or centerlines of streets, alleys, railroad, and other rights-of-way, they shall be determined by dimensions shown on the zoning map;
- B. Where actual streets or other features on the ground vary from those shown on the zoning map, interpretations or adjustments shall be made by the planning commission;
- C. Where a district boundary line, as shown on the zoning map, divides a lot in single ownership at the time of passage of the code, the zoning district classification that has been applied to greater than fifty percent of such lot shall apply.

18.05.040 - Residential and multifamily zones.

- A. R-20 Residential-20,000. This zone is intended to ensure that the rural character of certain portions of the city is maintained. Residential development is expected to consist of large custom single-family dwellings on uniquely configured lots which are designed to be sensitive to topographic and environmental considerations. The average lot size is twenty thousand square feet at densities of one to two dwellings per acre.
- B. R-15 Residential-15,000. This zone is intended for single-family dwellings with a minimum density of two to three dwellings per acre. This zone will permit the rural character of a number of existing neighborhoods to be maintained. The average lot size is fifteen thousand square feet.
- C. R-12 Residential-12,000. This zone is intended for single-family dwellings with densities of three to four dwelling units per acre. This zone is designated for areas with steep topography for greater flexibility in site layout, and where potential hazards do not exist. The average lot size is twelve thousand square feet.
- D. R-IQ10 Residential-10,000. This zone is intended for single-family dwellings with densities of four to five dwellings per acre. This zone is intended to be zoned near low density residential districts, and where potential natural hazards do not exist. The average lot size is ten thousand square feet.
- E. R-7.5 Residential-7,500. This zone is intended for single-family dwellings with densities of five to six dwellings per acre. This zone should have less slope than lower density zones, and be adjacent to existing high density residential districts. The average lot size is seven thousand five hundred square feet.
- F. R-6 Residential-6,000. This zone is intended for single-family dwellings with densities of six to seven dwellings per acre. The slope of property is less than other lower density residential zones. This zone serves a transition to multifamily or commercial zones. The average lot size is six thousand square feet.
- G. R-5 Residential-5,000. This zone is intended for single-family dwellings, either attached or detached, with densities of up to eight and one-half dwellings per acre. The slope of property is less than other medium density residential zones. Like the R-6 district, this zone serves as a transition to multifamily or commercial zones. The average lot size is five thousand square feet.
- H. MF-10 Multifamily Residential. This zone provides for a diversity of dwellings such as duplexes, triplexes, fourplexes, rowhouses, and apartment complexes, with a density of up to ten units per acre. It is desirable for this zone to be adjacent to parks and multi-modal transportation systems. This zone can also serve as a transition between commercial and residential zones.
- MF-18 and MF-24 Multifamily Residential. These zones are intended to provide for dwellings such as rowhouses and apartment complexes. It is desirable for these zones to be adjacent to parks and multi-modal transportation systems. These zones also serve as a transition between commercial and residential zones.
- J. MF-C Cottage. This is an overlay zone, which is intended to increase the housing supply and style choices for smaller, single-level dwellings. It is desirable that cottages are designed to include unique architectural elements such as a front porch, steep-pitch gable roof, and a recessed garage; and to accommodate those with mobility impairments. This overlay zone may be utilized within multi-family zones only, and upon approval of a zoning district change.

Commented [LH8]: This zone was removed with the recently adopted zone map.

Commented [LH9]: This zone was removed with the recently adopted zone map.

18.05.050 - Commercial and industrial zones.

The purpose of the commercial, industrial, and high technology zones are to provide services and employment primarily to residents. These areas are zoned according to the services they provide. As a result, each zone has different characteristics as summarized below:

- A. NC Neighborhood Commercial. This zone provides for the day-to-day needs of the immediate neighborhood. This zone is intended to be small, but fairly numerous throughout the city. Convenience goods (e.g., food, drugs and sundries), along with personal services (e.g., dry cleaning, barbershop or beauty shop), are common goods and services offered.
- B. CC Community Commercial. This zone provides for the goods and services of longer-term consumption, and tend to be higher-priced items than the neighborhood commercial zone district. Typical goods include clothing, hardware and appliance sales. Some professional services are offered, e.g., real estate office or bank. Eating and drinking establishments may also be provided. This zone tends to vary in size, but is larger than the neighborhood commercial zone.
- C. RC Regional Commercial. This zone provides apparel, home furnishings, and general merchandise in depth and variety, as well as providing services for food clusters and some recreational activities. Regional commercial is the largest of the commercial zones and is designed to serve the region or a significant portion of the region's population.
- D. DC Downtown Commercial. This zone is designated as a large community commercial area, providing a large range of goods and services. This area is designed to promote commercial diversification to serve the immediate residential and office uses in the surrounding areas. Compact development is encouraged that is supportive of transit and pedestrian travel, through higher building heights and floor area ratios than those found in other commercial districts.
- E. LI Light Industrial. This zone provides for uses that are more compatible with commercial, residential, or multifamily uses. Typical uses in this zone include assembly and manufacturing of electronic and precision instruments. More intensive industry, e.g., metal fabrication, is excluded.
- F. Ll/BP Light Industrial/Business Park. This zone provides for uses such as, offices related to industrial usage, research and development, limited commercial, and associated warehousing uses, including the provision of employee recreation opportunities. Development in campus-like setting with generous landscaping, well-designed buildings and near major traffic corridors is anticipated.
- G. HI Heavy Industrial. This zone provides for a wide range of industrial and manufacturing uses. Types of activities in this zone include assembly, manufacturing, fabrication, processing, bulk handling and storage, research facilities, associated warehousing, and heavy trucking.
- H. MX Mixed Use. This zone provides for a wide range of commercial and residential uses. Compact development is encouraged that is supportive of transit and pedestrian travel.

18.05.060 - Overlay zones/special planning areas.

Overlay zones implement the goals and values expressed in the comprehensive plan, or special planning areas such as the North Dwyer Creek master plan. Uses within this area may be subject to standards which deviate from those in the primary zone.

18.05.070 - Park zoning.

The park zoning districts provide recreation and open space functions for the long-term benefit and enjoyment of city residents, adjacent neighborhoods and visitors. These districts apply only to land held in public trust.

Chapter 18.07 - USE AUTHORIZATION

Sections:

18.07.010 - Establishment of uses.

The use of a property is defined by the activity for which the building or lot is intended, designed, arranged, occupied or maintained. The use is considered permanently established when that use will, or has been, in continuous operation for a period exceeding sixty days. A use which will operate for less than one hundred eighty days is considered a temporary

Commented [LH10]: This section of the code was repealed.

use, and shall be governed by Chapter 18.47 "Temporary Use Permits." All applicable requirements of this code, or other applicable state or federal requirements, shall govern a use located in the city.

18.07.020 - Interpretation of land use tables.

The land use tables in this chapter determine whether a specific use is allowed in a zone district. The zone district is located on the vertical column and the specific use is located on the horizontal rows of these tables.

- A. If the letter "X" appears in the box at the intersection of the column and the row, the use is not allowed in that district, except for certain temporary uses.
- B. If the letter "P" appears in the box at the intersection of the column and the row, the use is allowed in that district subject to review procedures in accordance with CMC Chapter 18.55 "Administration and Procedures."
- C. If the letter "C" appears in the box at the intersection of the column and the row, the use is allowed subject to the conditional use review procedures specified in Chapter 18.43 "Conditional Use Permits," and the general requirements of the Camas Municipal Code.
- D. If the letter "T" appears in the box at the intersection of the row, the use is temporarily permitted under the procedures of Chapter 18.47 "Temporary Use Permits." Other temporary uses not listed may be authorized as provided in Chapter 18.47.
- E. If a number appears in a box at the intersection of the column and the row, the use is subject to the requirements specified in the note corresponding with the number immediately following the table.
- F. Uses accessory to a use permitted or conditionally permitted in any zone may be authorized subject only to those criteria and/or processes deemed applicable by the head of the planning department.
- G. If a use is not listed under either Section 18.07.030 Table 1 or 18.07.040 Table 2, and is not an accessory or temporary use, then the use shall be subject to a zoning code text amendment. Notwithstanding a zoning code text amendment, or whatever review process is deemed more applicable by the community development directors hallmay determine whether a proposed land use not specifically listed in a land use table is allowed in a zone. The director shall take into consideration the following when making a determination:
 - 1. Whether or not the proposed use in a particular zone is similar impact to other permitted or conditional uses or is compatible with other uses; and
 - 2. Whether or not the proposed use is consistent with the zone's purpose.

A use listed in one table but not the other shall be considered a prohibited use in the latter.

18.07.030 - Table 1—Commercial and industrial land uses.

KEY: P = Permitted Use C = Conditional Use X = Prohibited Use T = Temporary Use

Zoning Districts	NC	DC	СС	RC	MX	BP	LI/ BP	LI	н
Commercial Uses			_						
Animal kennel, commercial /_ boarding 6	Χ	Χ	Χ	E	Х	E	Χ	X	X
				P ¹¹		P ¹¹		P 11	P ¹¹
Animal shelter ⁶	Х	Х	Х	С	Х	С	Х	С	Р
Antique shop ⁶	Р	Р	Р	Р	Р	С	Х	Χ	Р
Appliance sales and service ⁶	Х	Р	Р	Р	Р	Р	Х	С	Р
Automobile repair (garage) ⁶	Х	Р	С	Р	Х	Р	Х	Р	Р
Automobile sales, new or used ⁶	Х	Р	Х	Р	Х	Р	Х	Р	Р
Automobile service station ⁶	Х	Р	С	Р	Х	Р	Х	Р	Р
Automobile wrecking ⁶	Х	Х	Х	Х	Х	Х	Х	Х	С
Bakery (wholesale) ⁶	Х	Х	Х	Р	Х	Р	P 5	Р	Р
Bakery (retail) ⁶	Р	Р	Р	Р	Р	Р	P 5	Р	Р

Commented [SF11]: This use was brought to our attention by a business owner. There should be locations in the city where it can be outright permitted.

Zoning Districts	NC	DC	СС	RC	МХ	ВР	LI/ BP	LI	н
Banks, savings and loan	Х	Р	Р	Р	Р	Р	P 5	Р	Р
Barber and beauty shops ⁶	Р	Р	Р	Р	Р	Р	P 5	Р	Р
Boat building ⁶	Х	Χ	Х	С	Χ	С	Χ	С	Р
Boat repair and sales ⁶	Х	Р	Х	Р	Х	Р	Х	Р	Р
Book store ⁶	С	Р	Р	Р	Р	Р	P 5	Р	Р
Bowling alley/billiards ⁶	Х	Р	Х	Р	Р	Р	Х	Р	Р
Building, hardware and garden supply store ⁶	Х	Р	С	Р	Р	Р	Х	Р	Р
Bus station ⁶	Х	С	С	Р	С	Р	Х	Р	Р
Cabinet and carpentry shop ⁶	Х	Р	С	Р	С	Р	P 5	Р	Р
Candy; confectionery store ⁶	Р	Р	Р	Р	Р	Р	P 5	Р	Р
Cart vendors 6	C	P	C	P	C	P	<u>p</u>	P	P
Cemetery ⁶	Х	Χ	Х	С	Χ	Х	Х	С	Р
Clothing store ⁶	С	Р	Р	Р	Р	Р	Х	Р	Р
Coffee shop, cafe ⁶ or kiosk	Р	Р	Р	Р	Р	Р	P 5	Р	Р
Convention center ⁶	Х	Р	Х	С	С	Р	Р	С	Х
Day care center ⁶	С	Р	Р	С	Р	С	P 5	С	С
Day care, adult	Р	Р	Р	Р	Р	Р	Р	Р	Р
Day care, family home ⁶	Р	Р	Р	Р	Р	Х	P 5	Р	Х
Day care, mini-center ⁶	Р	Р	Р	Р	Р	Р	P 5	Р	Х
Delicatessen (deli) ⁶	Р	Р	Р	Р	Р	Р	P 5	Р	Р
Department store ⁶	Х	Р	С	Р	Р	Р	Х	Р	Х
Electric vehicle battery charging station and rapid charging	Р	Р	Р	Р	Р	Р	Р	Р	Р
stations									
Equipment rental ⁶	С	Р	С	С	С	Р	P 5	Р	Р
Event center	Х	Р	С	Р	С	Р	Р	Р	Р
Feed store ⁶	Х	Χ	Х	Р	Χ	С	Χ	Р	Р
Fitness center/sports club ⁶	Х	Р	Р	Р	Р	Р	P 5	Р	Р
Funeral home ⁶	Х	Р	С	Р	Р	Х	Χ	Χ	Χ
Florist shop ⁶	Р	Р	Р	Р	Р	Р	P 5	Р	Х
Food cart/ Food truck / Food delivery business 6	х - <u>с</u>	Р	С	Р	С	Р	<u> </u>	Р	Χ
Furniture repair; upholstery ⁶	Х	Р	С	Р	Р	Р	Х	Р	Р
Furniture store ⁶	Х	Р	С	Р	Р	Р	Χ	Р	Х
Gas/fuel station ⁶	Х	Р	С	Р	Х	Р	Х	Р	Р
Gas/fuel station with mini market ⁶	Х	Р	С	Р	Χ	Р	Χ	Р	Р
Grocery, large scale ⁶	Х	Р	С	Р	Р	C ₈	Х	Р	Р
Grocery, small scale ⁶	P	Р	С	Р	Р	Р	Х	Р	Р
Grocery, neighborhood scale ⁶	Р	Р	Р	Р	Р	Р	P 5	Р	Х
Hospital, emergency care ⁶	Х	С	Р	Р	Р	Р	Х	Р	Х
Hotel, motel ⁶	Х	С	С	Р	Р	Р	Х	Р	Х
Household appliance repair ⁶	Х	Р	С	Р	Р	Р	Х	Р	Р
Industrial supplies store ⁶	Х	Р	Х	С	С	С	Х	С	Р
Laundry/dry cleaning (industrial)	Х	Х	Х	Р	Х	Х	Х	Р	Р
Laundry/dry cleaning (retail) ⁶	Р	Р	Р	Р	Р	Р	P 5	Р	Р
Laundry (self-serve)	Р	Р	Р	Р	Р	Р	Х	Р	Р
Liquor store ⁶	Х	Р	С	Р	С	С	Х	С	С
Machine shop ⁶	Х	Х	С	С	С	С	P 5	С	Р
iviacilile silop	, ,							_	

Commented [SF12]: There isn't a definition for cart vendors in CMC. Outdated term and would like to avoid confusion with "food carts". See below.

Commented [SF13]: Cart vendors were allowed as a CUP in the NC zone.

Zoning Districts	NC	DC	СС	RC	MX	BP	LI/ BP	LI	н
Marijuana producer	Х	Х	Х	Х	Х	Х	Х	Х	Х
Marijuana retailer	X	Х	Х	Х	Х	Х	Х	Х	Х
Medical or dental clinics (outpatient) ⁶	С	Р	P	Р	Р	Р	P 5	Р	Р
Mini-storage/vehicular storage ⁶	X	Х	С	С	Х	Р	Х	Р	Р
Manufactured home sales lot ⁶	Х	Х	Х	Р	Х	Х	Х	Р	Р
Newspaper printing plant ⁶	Х	Р	С	С	Х	Х	Х	Р	Р
Nursery, plant ⁶	Х	Р	С	С	С	С	Х	С	Р
Nursing, rest, convalescent, retirement home ⁶	С	Р	Р	Р	Р	Х	Х	Х	Х
Office supply store ⁶	Х	Р	Р	Р	Р	Х	P 5	Р	Р
Pawnshop ⁶	Х	Х	Х	Х	Х	Х	Х	С	С
Parcel freight depots ⁶	Х	Р	Х	Р	Х	Р	P 5	Р	Р
Pet shops ⁶	Х	Р	Р	Р	Р	Р	Х	Р	С
Pharmacy ⁶	Х	Р	Р	Р	Р	Р	P 5	Р	Р
Photographic/electronics store ⁶	Х	Р	Р	Р	Р	Р	P 5	Р	Р
Plumbing, or mechanical service ⁶	Х	Х	Х	Р	С	Р	Х	Р	Р
Printing, binding, blue printing ⁶	С	Р	Р	Р	Р	Р	P 5	Р	Р
Professional office(s) ⁶	С	Р	Р	Р	Р	Р	Р	Р	Р
Public agency ⁶	С	Р	Р	Р	Р	Р	Р	Р	Р
Real estate office ⁶	С	Р	Р	Р	Р	Р	Т	Р	Р
Recycling center ⁶	Х	Х	Х	Х	Х	Х	Х	Р	Р
Recycling collection point ⁶	Tor	Р	Tor	Tor	С	С	P 5	Р	Р
	С		С	С					
Recycling plant ⁶	Х	Х	Х	Х	Х	Х	Х	С	Р
Research facility ⁶	Х	Р	С	С	Х	Р	Р	Р	Р
Restaurant ⁶	С	Р	Р	Р	С	Р	P 5	Р	Р
Restaurant, fast food ⁶	Х	Р	С	Р	С	Р	P 5	Р	Р
Roadside produce stand ⁶	Т	Т	Т	Т	С	Х	Т	Т	Т
Sand, soil, gravel sales and storage ⁶	Х	Х	Х	Х	Х	Х	Х	С	Р
Second-hand/consignment store ⁶	С	Р	Р	Р	Р	Р	Х	Р	Р
Sexually oriented business 1,5	Х	Х	Х	Х	Х	Х	Р	Х	Х
Shoe repair and sales ⁶	Р	Р	Р	Р	Р	Р	Х	Р	Р
Smoke shop/head shop ⁹	Х	Х	Р	Р	Х	Х	Х	Х	Х
Stock broker, brokerage firm	Р	Р	Р	Р	Р	Р	Р	Р	Р
Specialty goods production (e.g. brew pub)	Р	Р	Р	Р	Р	Р	Р	Р	Р
Taverns ⁶	Х	Р	С	Р	С	Р	Х	Р	Р
Theater, except drive-in ⁶	X	P	С	P	P	P	X	P	P
Truck terminals ⁶	X	С	X	С	X	X	X	С	P
Veterinary clinic ⁶	X	P	C	P	P	P	X	P	P
Video rental store 6	P	P	P	P	P	P	X	P	X
Warehousing, wholesale and trade ⁶	X	X	X	C	C	P	P ⁵	P	P
Warehousing, bulk retail ⁶	X	X	X	С	С	X	X	P	P
Manufacturing and/or processing of the following:	-								
Cotton, wool, other fibrous material	Х	Х	Х	Х	Χ	Р	Х	Р	Р
Food production or treatment	X	X	X	C	C	P	X	P	C
Foundry	X	X	X	X	Х	X	X	С	С
Furniture manufacturing	X	P	X	X	C	C	X	P	P
Gas, all kinds (natural, liquefied)	X	X	X	X	Х	X	X	X	С
ous, an amus (matural, mqueneu)	^	^	^	^		^	_ ^	^	

Zawina Districts	NC	DC	СС	RC	МХ	ВР	LI/	LI	н
Zoning Districts	IVC	DC		, KC	IVIA	DF	BP	L	
Gravel pits/rock quarries	Х	Х	Х	Х	Х	Х	Х	С	Р
Hazardous waste treatment—Off-site	X	X	X	Х	Х	X	Χ	Х	Р
Hazardous waste treatment—On-site	X	Х	Х	Χ	Χ	Χ	Χ	Χ	Р
Junkyard/wrecking yard	X	Х	X	X	Х	Х	Х	Х	С
Metal fabrication and assembly	X	Х	Х	Χ	Χ	С	Х	Х	P
Hazardous waste treatment—On-site	Х	Х	Х	Х	Х	Х	Х	Х	Р
Paper, pulp or related products	Х	Х	Χ	Χ	Χ	Χ	Χ	Х	Р
Signs or other advertising structures	Х	Х	Х	С	С	С	Р	С	Р
Electronic equipment	Х	Р	Х	Х	Χ	Х	Р	Р	Р
Industrial Uses									
High-tech industry	Х	Р	Χ	Χ	Р	Р	P 2	Х	Х
Manufacturing of miscellaneous goods (e.g. musical	Х	Х	Х	Х	С	Х	Х	Р	Р
instruments, toys, vehicle parts)									
Optical goods	Х	С	С	С	С	Р	P 5	Р	Р
Packaging of prepared materials	Х	Х	С	Р	С	С	P 5	С	Р
Scientific and precision instruments	Х	Р	Х	Х	Х	Р	Р	Р	Р
Recreational, Religious, Cultural Uses	<u>'</u>								
Auditorium ⁶	С	Р	Р	Р	Р	Р	Х	Р	Р
Community club ⁶	С	Р	Р	Р	Р	Р	Х	Р	Р
Church ⁶	Р	Р	Р	Р	Р	Р	Х	Р	Р
Golf course/driving range ⁶	Р	Х	Р	Р	Х	Р	P 5	Р	Р
Library ⁶	С	Р	Р	Р	Р	Р	Х	Р	Р
Museum ⁶	С	Р	Р	Р	Р	Р	Х	Р	Р
Recreational vehicle park ⁶	Х	Х	Х	С	Х	Х	Х	Р	Р
Open space ⁶	Р	Р	Р	Р	Р	Р	Р	Р	Р
Park or playground	Р	Р	Р	Р	Р	Р	Р	Р	Р
Sports fields ⁶	С	Х	Р	Р	Р	Р	Х	Р	Р
Trails	Р	Р	Р	Р	Р	Р	Р	Р	Р
Educational Uses									
College/university ⁶	Р	Р	Р	Р	Р	Р	Х	Р	Р
Elementary school ⁶	Р	Р	Р	Р	Р	Р	Х	Р	Р
Junior or senior high school ⁶	Р	Р	Р	Р	Р	Р	Х	Р	Р
Private, public or parochial school ⁶	Р	Р	Р	Р	Р	Р	Х	Р	Р
Trade, technical or business college ⁶	Р	Р	Р	Р	Р	Р	Р	Р	Р
Residential Uses									
Adult family home	C	₽	P	X	P	X	X	X	X
Assisted living	E	P	P	X	P	X	X	X	X
Bed and breakfast	P	P	P	X	P	X	X	X	X
Designated manufactured home	X	X	X	X	P	X	X	X	X
Duplex or two family dwelling	X	C/P	X	X	P	X	X	X	X
		7			_				
Group home	E	Þ	P	X	P	X	X	X	X
Home occupation	P	₽	₽	X	₽	X	X	X	X
Housing for the disabled	P	Þ	Þ	X	P	X	X	X	X
Apartment	X	₽	X	X	₽	X	X	X	X
Residence accessory to and connected with a business	P	P	P	X	P	X	X	X	X

Commented [SF14]: This section of the table appears to have been inadvertently duplicated when footnote 10 was added.

Zoning Districts	NC	DC	СС	RC	MX	ВР	LI/ BP	LI	н
Single family attached (e.g. rowhouses)	X	C/P ₹	×	×	Þ	×	×	×	X
Single family dwelling	×	X	X	X	P	X	X	X	X
Residential Uses in Commercial and Industrial Zones									
Adult family home	С	Р	Р	Х	Р	Х	Х	Х	Х
Assisted living	С	Р	Р	X/P	Р	Х	Х	Х	Х
Bed and breakfast	Р	Р	Р	Х	Р	Х	Х	Х	Х
Designated manufactured home	Х	Х	Х	Х	Р	Х	Х	Х	Х
Duplex or two-family dwelling	Х	C/P	Х	Х	Р	Х	Х	Х	Х
Group home	С	Р	Р	Х	Р	Х	Х	Х	Х
Home occupation	Р	Р	Р	X/P 10	Р	Х	Х	Х	Х
Housing for the disabled	Р	Р	Р	X/P	Р	Х	Х	Х	Х
Apartment, <u>row houses,</u> multifamily development	Х	C/P	X/P 10	X/P	<u>P-C</u>	Х	Х	Х	Х
Residence accessory to and connected with a business	Р	Р	Р	X/P	Р	х	Х	Х	Х
Single-family dwelling	Х	Х	Х	Х	Р	Х	Х	Х	Х
Communication, Utilities and Facilities		1							
Electrical vehicle infrastructure	Р	Р	Р	Р	Р	Р	Р	Р	Р
Major telecommunication facility 6	×	X	X	X	X	X	X	X	E
Minor telecommunication facility	P	₽	₽	₽	₽	₽	₽	C	P
Wireless communications facility- ^{3,6}			R		Chapt P C P		<u>35</u>		
Facilities, minor public	Р	Р	Р	Р	С	Р	Р	С	Р
Facility, essential ⁶	Х	Х	С	С	С	С	Р	С	С
Railroad tracks and facilities ⁶	С	Х	С	С	С	Х	Х	С	С
Temporary Uses									
Temporary sales office for a development ⁴	Т	Т	Т	Т	Т	Т	Т	Т	Т

Notes:

- 1. See CMC Chapter 5.36 Sexually Oriented Businesses for additional regulations for siting sexually oriented business facilities
- 2. Similar uses are permitted in the zone district only at the discretion of the community development director or designee.
- 3. See CMC Chapter 18.35 "Telecommunication Ordinance" for wireless communication uses permitted according to the zone district. Reserved.
- 4. See CMC Chapter 18.47 "Temporary Uses" for additional regulations.
- 5. See secondary use provisions of LI/BP zone.
- 6. See CMC Chapter 18.19 "Design Review" for additional regulations. CMC Chapter 18.19 is not applicable to development in the LI/BP zone.
- 7. Residential uses may be outright permitted if part of a mixed use building, where residential use is not located on the ground level; otherwise it shall be a conditional use.

- 8. If grocery store is less than one hundred thousand square feet then use is outright permitted. If one hundred thousand square feet or over then a conditional use permit is required.
- 9. A. Must be sited a minimum one thousand feet of the perimeter of the grounds of any elementary or secondary school, playground, recreation center or facility, child care center, public park, public transit center, or library, or game arcade to which is not restricted to persons twenty-one years or older as defined in WAC 314-55-010 on June 20, 2015;
- B. The business shall post clear signage in a conspicuous location near each public entrance stating no person under the age of twenty-one may enter the premises; and
- C. No smoke shop/head shop subject to this note shall be located within five miles of an existing lawfully established smoke shop/head shop. All measurements under (A) and (C) shall be measured from the nearest property line of the property on which the use is proposed to the nearest property line of an existing business utilizing Clark County GIS.
- 10. Allowed as approved in a mixed use planned development (MXPD) overlay area.
- 11. Conditional use permit is required if facilities for kennels are proposed outdoors.

18.07.040 - Table 2—Residential and multifamily land uses.

KEY: P=Permitted Use C=Conditional Use X = Prohibited Use T = Temporary Use

Authorized Uses in Residential and Multifamily Zones

	R	MF
Residential Uses		
Adult family home, residential care facility, supported living arrangement, or housing for the disabled 1	Р	Р
Apartments	P 2	Р
Assisted living 1	С	Р
Designated manufactured homes	Р	Р
Duplex or two-family dwelling	С	Р
Manufactured home	Х	Χ
Manufactured home park	Х	С
Nursing, rest, convalescent, retirement home 1	С	Р
<u>Single-familyResidential</u> attached <u>housing for three or more units (e.g., rowhouses)</u>	<u>X /</u> P 2	Р
Single-family dwelling (detached)	Р	Р
Incidental Uses		
Accessory dwelling unit	Р	Р
<u>Animal training, kennel, boarding</u>	<u>X</u>	<u>C</u>
Day care center 1	С	Р
Day care, family home	Р	Р
Day care, minicenter 1	С	Р
Electric vehicle battery charging station and rapid charging stations	Р	Р
Gardening and horticulture activities	Р	Р
Home occupation	Р	Р
Bed and breakfast 1	С	С
Recreation/Religious/Cultural		
Church 1	С	С
Community clubs, private or public 1	С	С
Library 1	С	С
Museum 1	С	С
Open space 1	Р	Р

	R	MF
Public or semi-public building 1	C	С
Park or playground	Р	Р
Sports fields 1	С	С
Trails	Р	Р
Educational Uses		
Private, public or parochial school 1	С	С
Trade, technical, business college 1	X	<u> </u>
College/university 1	X	Х
Communication and Utilities		
Major communication facility 1	×	×
Minor communication facility	€	€
Wireless communication facility 1	Refer	to Chapter
	18.35	
		€ €
Facilities, minor public	C	С
Public utilities, minor	С	С
Pumping station 1	С	С
Railroad tracks and facilities 1	С	С
Temporary Uses		
Sales office for a development in a dwelling 1, 4	Т	Т
Sales office for a development in a trailer 3, 4	Т	Т

Notes:

- 1. See Chapter 18.19 "Design Review" for additional regulations.
- 2. Permitted in the R zones as part of a planned development only.
- 3. Site plan review required per CMC Section 18.18.020(A)(1).
- 4. Notwithstanding the time limitations of a temporary use, a sales office proposed and approved through a Type III application may be approved with a longer time frame than one hundred eighty days.

Chapter 18.09 - DENSITY AND DIMENSIONS

18.09.030 - Table 1—Density and dimensions for commercial and industrial zones.

	NC	DC	СС	RC	MX	LI	ВР	HI	LI/BP Note
Bulk Regulations									
Maximum Density (dwelling units/net acre)	<u>n/a</u>	None	<u>n/a</u>	<u>n/a</u>	<u>24</u>	<u>n/a</u>	<u>n/a</u>	<u>n/a</u>	<u>n/a</u>
Minimum lot area (square feet)	5,000	Note 1 None	Note 1 None	Note 1 None	1,800	10,000	½ acre	Note 1 None	10 acres
Minimum lot width (feet)	40	None Note		¹ None	Note 1 None	100	100	Note 1 None	Not specified
Minimum lot depth (feet)	40	>Note 1 None	Note 1 None	Note 1 None	Note 1 None	None None	100	Note 1 None	Not specified
Setbacks-: Commercial and in	ndustrial o	developmen	t setbacks	shall be as	s follows, unle	ss along a flanking	street o	f a corne	r lot. If

Setbacks-: Commercial and industrial development setbacks shall be as follows, unless along a flanking street of a corner lot. If along flanking street, then the setback must be treated like a front, and provide safe sight distance.

Commented [LH15]: Density is added to this table similar to the residential table.

	NC	DC	СС	RC	MX	LI	BP	HI	LI/BP Note
Minimum front yard (feet) ^{Note 3}	15	Note S <u>None</u>	Note S <u>None</u>	Note 5None	Note <u>3⁶</u>	Not specified	15	Note 1 None	5' per 1 foot of building height (200' minimum)
Minimum side yard (feet)	None/ 10 Note 12	Note 1 None	Note 1 None	Note 1 None	Note 1 None' 10'	15' or 25' if abutting a residential area	15	None None	100' for building; 25' for parking
Minimum rear yard (feet)	Note 1 None	Note 1 None	Note 1 None	Note 1 None	Note 1 None25'	25′	50	1None	100' for building; 25' for parking area
Lot Coverage									
Lot coverage (percentage)	85%	Note 1 None	Note 1 None	Note 1 None	Note 1 None 1 story (60%) 2 stories or more (50%)	70%	50%	None None	1 story (30%) 2 stories (40%) 3 stories (45%)
Building Height									
Maximum building height (feet)	2.5 stories; or 35	Note 1 None	Note 1 None	Note 1 None	Note 1 None	acre or less: 35' 1 to 2 acres: 45' 2 acres or more: 60'	Note 1 None	Note 1 None	60

Notes:

- 1. No limitation.
- 12. If along a flanking street of corner lot.
- 3. On corner parcels, (parcels bordered by two or more streets), the setback requirements shall be the same for all street frontages. Front setback restrictions shall apply.
- 24. The densities and dimensions in the LI/BP zone may be reduced under a planned industrial development. See Chapters 18.20 North Dwyer Creek Residential Overlay and 18.21 Light Industrial/Business Park.
- 5. Existing non-conforming Aresidential dwelling units shall satisfy the setbacks of CMC Section 18.09.040 Table 21, based on comparable lot size.
- <u>36</u>. Maximum setback at front building line is ten feet.

18.09.040 - Table 21—Density and dimensions—Single-family residential zones. Density and Dimensions for Single-family Residential Zones ¹

	R-5	R-6	R-7.5	R-10	R-12	R-15	R-20
		A. Stand	lard New Lot	S			
Maximum density (dwelling	8.7	7.2	5.8	4.3	3.6	2.9	2.1
units/ <mark>gross_net_</mark> acre)							
Average lot area (square feet) 5	5,000	6,000	7,500	10,000	12,000	15,000	20,000
Minimum lot size (square feet)	4,000	4,800	6,000	8,000	9,600	12,000	16,000
Maximum lot size (square feet) 4	6,000	7,200	9,000	12,000	14,400	18,000	24,000
		9,000	12,000	<u>14,000</u>	<u>18,000</u>	24,000	
Minimum lot width (feet)	50	60	70	80	90	100	100
Minimum lot depth (feet)	80	90	90	100	100	100	100
Maximum building lot coverage	45%	40%	40%	35%	30%	30%	30%
Maximum building height (feet) 3	35	35	35	35	35	35	35
	В	. Density	Transfer Lot	S ¹			
Maximum density (dwelling	8.7	7.2	5.8	4.3	3.6	2.9	2.1
units/ <u>netgross</u> acre							
Minimum lot size (square feet)	3,500	4,200	5,250	7,000	8,400	10,500	14,000
Maximum lot size (square feet) 4	6,000	7,200	9,000	12,000	14,400	18,000	24,000
Minimum lot width (feet) 1	40	50	60	60	70	80	90
Minimum lot depth (feet) 1	80	80	80	90	90	100	100
Maximum building lot coverage	45%	40%	40%	40%	35%	35%	30%
Maximum building height (feet) ³	35	35	35	35	35	35	35

Commented [LH16]: Consistency with buildable (unencumbered) lands data and realistic expectations for developers.

Commented [SF17]: Allows more flexibility, but does not create lots that can later be divided as their size is just under double the average lot size of the zone. For example, in an R-6 zone, a 12,000 square foot lot can be divided into two lots with an average size of 6,000 square feet each.

18.09.040 - Table 2—Building setbacks for single-family residential zones.

Setbacks based on average lot sizes (not zone specific) ²	Up to 4,999 sq. ft.	5,000 to 7,499 11,999 sq. ft.	7,500 to 9,999 sq. ft.	10,000 to 11,999 sq. ft.	12,000 to 14,999 sq. ft.	15,000 to 19,999 sq. ft.	20 <u>15</u> ,000 or more sq. ft.
Minimum front yard (feet)	15 - <u>20</u>	20	20	20	25	30	30
Minimum side yard and corner lot rear yard (feet)	5	5	5	5	10	15	15
Minimum side yard flanking a street (feet)	15	20	20	20	25	30	30
Minimum rear yard (feet)	20	25	25	25	30	35	35
Minimum lot frontage on a cul-de-sac or curve (feet)	25	30	30	30	35	40	40

Notes to Tables 1 and 2:

- 1. For additional density provisions, see CMC Sections 18.09.060 through 18.09.180.
- 2. Setbacks may be reduced tomust be consistent with average lot sizes of the development in which it is located. Notwithstanding the setbacks requirements of this chapter, setbacks and/or building envelopes clearly established on an approved plat or development shall be applicable.
- 3. Maximum building height: three stories and a basement, not to exceed height listed.
- 4. For parcels with an existing dwelling, a one time exception may be allowed to partition from the parent parcel a lot that exceeds the maximum lot size permitted in the underlying zone. Any further partitioning of the parent parcel or the oversized lot must comply with the lot size requirements of the underlying zone.

Commented [SF18]: Separate the dimension tables to reduce the confusion of setbacks being based on lot sizes. Also, two zones will not be part of the table above, which would further confuse this chart after revision.

- 5. Average lot area is based on the square footage of all lots within the development or plat. The average lot size may vary from the stated standard by no more than five hundred square feet.
- 6. The maximum building lot coverage for single-story homes may be up to forty-five percent in R-6 and R-7.5 zones, and forty percent in R-10 and R-12 zones. To qualify for increased lot coverage, a single-story home cannot include a basement or additional levels.

18.09.050 – Table 1 Density and dimensions for multifamily residential zones.

	MF-10	MF-18	MF 24	MF-C Overlay
		Den	sity	
Maximum density (dwelling units per gross-net acre)	10	18	24	18 24
Minimum density (dwelling units per netgross acre)	6.0	6.0	6.0	6.0
		Standa	rd lots	
Minimum lot area (square feet)	3,000	2,100	1,800	None
Minimum lot width (feet)	30- 36	20 -26	20	0 - <u>None</u>
Minimum lot depth (feet)	70	60	60	0 - <u>None</u>
Maximum gross floor area (GFA) per dwelling unit (square feet)	No max	No max	No max	1,000 Note 4
		Setb	acks	
Minimum front yard/at garage front (feet)	15/ <mark>20</mark> 18	10/ <u>20</u> 18	10/ <u>20</u> 18	0/ <u>2018</u>
Minimum side yard (feet)	3 Note 1	3 Note 1	3_Note 1	0 / If abutting R-zone than setback is 10'
Minimum side yard, flanking a street (feet)	15	15	15	15
Minimum rear yard	10	10	10	0 / If abutting R-zone than setback is 10'
		Lot cov	erage/	
Maximum building lot coverage	55%	65%	75%	Building coverage is limited by a minimum of 200 sq. ft. of useable yard adjacent to each dwelling unit.
		Building	height	
Maximum building height (feet)	35 Note 2	45 Note 2	45_Note 2	18 Note 3

Commented [LH19]: Driveways are not deep enough as vehicles hang out over the sidewalk.

Table 3 Notes:

- 1. The non-attached side of a dwelling unit shall be three feet, otherwise a zero-lot line is assumed.
- 2. Maximum building height: three stories and a basement but not to exceed height listed above.
- 3. Maximum building height: one story and a basement but not to exceed height listed above.
- 4. GFA in this instance does not include covered porches or accessory structures as defined per CMC 18.17.040.

18.09.140 - Front yard—Exception.

- A. Commercial and Industrial Districts. For a lot in a NC, CC, RC, LI or HI district proposed for commercial or industrial development, which is across a street from a residential (R) zone, the yard setback from the street shall be fifteen feet.
- B. Sloping Lot in any Zone. If the natural gradient of a lot from front to rear along the lot depth line exceeds an average of twenty percent, the front yard may be reduced by one foot for each two percent gradient over twenty percent. In no case under the provisions of this subsection shall the setback be less than ten feet. The front of a garage shall not be closer than 18 feet from the back of the sidewalk.

Chapter 18.11 - PARKING

Sections:

18.11.020 - Design.

The design of off-street parking shall be as follows:

- A. Ingress and Egress. The location of all points of ingress and egress to parking areas shall be subject to the review and approval of the city.
- B. Backout Prohibited. In all commercial and industrial developments and in all residential buildings containing five or more dwelling units, parking areas shall be so arranged as to make it unnecessary for a vehicle to back out into any street or public right-of-way.
- C. Parking Spaces—Access and Dimensions. Adequate provisions shall be made for individual ingress and egress by vehicles to all parking stalls at all times by means of unobstructed maneuvering aisles. The city is directed to promulgate and enforce standards for maneuvering aisles and parking stall dimensions, and to make such standards available to the public.
 - 1. Off-street parking space dimensions shall be as follows or as otherwise approved by the director:
 - a. Standard spaces shall be a minimum of 9.0 feet in width;
 - b. Standard spaces shall be a minimum of 18.0 feet in length.
 - 2. Aisle width dimensions shall be as follows or as otherwise approved by the director:
 - a. One-way aisle width shall be 15 feet
 - b. Two-way aisle width shall be 24 feet
- D. Small Car Parking Spaces. A maximum of thirty percent of the total required parking spaces may be reduced in size for the use of small cars, provided these spaces shall be clearly identified with a sign permanently affixed immediately in front of each space containing the notation "compacts only." Spaces designed for small cars may be reduced in size to a minimum of eight feet in width and fifteen feet in length. Where feasible, all small car spaces shall be located in one or more contiguous areas and/or adjacent to ingress/egress points within parking facilities. Location of compact car parking spaces shall not create traffic congestion or impede traffic flows.

Chapter 18.13 - LANDSCAPING

Sections:

18.13.010 - Purpose.

The purpose of this chapter is to establish minimum standards for landscaping in order to provide screening between incompatible land uses, minimize the visual impact of parking areas, provide for shade, minimize erosion, and to implement the comprehensive plan goal of preserving natural beauty in the city.

18.13.020 - Scope.

Landscaping standards shall apply to all new multifamily, commercial, industrial, _and_governmental uses, including change of use, and parking lots of _with greater than four spaces, and any development that is subject to Design Review (Refer to Chapter 18.19 Design Review) or more. For conditional uses permitted in residential and multifamily districts, such

as churches, schools, civic organizations, etc., the standards for landscaping will be the same as the landscaping standards in community commercial zones.

18.13.030 - Expansion.

In a case where a site expands, landscaping shall be provided only for the percentage of expansion.

18.13.040 - Procedure.

Detailed plans for landscaping shall be submitted with plans for building and site improvements. Included in the plans shall be type and location of plants and materials.

18.13.050 - Landscaping standards.

- A. The property owner shall be responsible for any future damage to a street, curb, or sidewalk caused by landscaping.
- B. Landscaping shall be selected and located to deter sound, filter air contaminants, curtail erosion, minimize stormwater run-off, contribute to living privacy, reduce the visual impacts of large buildings and paved areas, screen, and emphasize or separate outdoor spaces of different uses or character. The required landscaping must be a combination of trees, shrubs, and ground cover to achieve these purposes.
- C. Plants that minimize upkeep and maintenance shall be selected.
- D. Plants shall complement or supplement surrounding natural vegetation.
- E. Plants chosen shall be in scale with building development.
- **<u>FC</u>**. Minimum landscaping as a percent of gross site area shall be as follows:

Zone	Percent of Landscaping Required
HI	20%
RC, LI	15%
CC	10 <u>15</u> %
MX	10 15%
NC, MF	510% on lots less than 10,000 square feet; 1015% on lots greater than 10,000 square feet
ВР	(see Section 18.37.040 "Landscaping standards")
LI/BP	(see Section 18.21.070 "Landscaping standards")
Parking lots	(see Section 18.13.060 of this chapter)

standards that are within the engineering Design Standards Manual, unless a code regulation would be more appropriate.

Commented [SF20]: Goal is to remove language and

Commented [SF21]: Consistent with the requirements within the Camas Design Standard Manual.

- **Commented [SF22]:** Throughout the code, the minimum tree size is 2"
- GD. Deciduous trees shall have straight trunks, be fully branched, have a minimum caliper of one-halftwo inches, be equivalent to a fifteen-gallon container size, and be adequately staked for planting.
- HE. Evergreen trees shall be a minimum of five feet in height, fully branched, and adequately staked for planting.
- 4.E Shrubs shall be a minimum of five-gallon pot size. Upright shrubs shall have a minimum height at planting of eighteen inches. Spreading shrubs at planting shall have a minimum width of eighteen inches (smaller shrub sizes may be approved where it is more appropriate within a particular landscape plan).
- J.G Ground cover, defined as living material and not including bark chips or other mulch, shall at planting, have a maximum spacing of twelve inches on center for flats, and a maximum twenty-four inches on center between mature plants from containers of one gallon or larger.
- KH. Appropriate measures shall be taken, e.g., installations of watering irrigation systems, to assure landscaping success. If plantings fail to survive, it is the responsibility of the property owner to replace them.

L. Trees shall not be planted closer than twenty five feet from the curb line of the intersections of streets or alleys, and not closer than ten feet from private driveways (measured at the back edge of the sidewalk), fire hydrants, or utility poles.

M. Street trees shall not be planted closer than twenty feet to light standards. Except for public safety, no new light standard location should be positioned closer than ten feet to any existing street tree, and preferably such locations will be at least twenty feet distant.

N. Trees shall not be planted closer than two and one-half feet from the face of the curb except at intersections, where it should be five feet from the curb in a curb return area.

- O. Where there are overhead power lines, tree species that will not interfere with those lines shall be chosen.
- P. Trees shall not be planted within two feet of any permanent hard surface paving or walkway. Sidewalk cuts in concrete for trees shall be at least four feet by four feet; however, larger cuts are encouraged because they allow additional area and water into the root system and add to the health of the tree. Space between the tree and such hard surface may be covered by permeable nonpermanent hard surfaces such as grates, bricks on sand, paved blocks, cobblestones, or ground cover.
- QI. Required Tirees, as they grow, shall be pruned to their natural form to in accordance with the International Society of Arboriculture. The pruned tree will provide at least eight feet of clearance above sidewalks and twelve feet above street roadway surfaces
- RJ. Existing trees may be used as street trees if there will be no damage from the development which will kill or weaken the tree. Sidewalks of variable width and elevation may be utilized to save existing street trees, subject to approval by the city.
- SK. Vision clearance hazards shall be avoided prohibited.
 - Street trees and other required landscaping which dies or is removed, must be replaced within one year of death or removal. Replacement street trees may be an alternative species from the city's recommended tree list, and may be in a different location as approved by the city.

18.13.055 - Landscape buffering standards.

A. Landscape buffers shall be in compliance with the below referenced table:

Table 1- Landscape Buffers

Abutting zone 2	Resid	ential	Comm	iercial	Busine	ss Park	Indu	strial
Uses on Site U	Not Separated by a Street	Separated by a Street	Not Separated by a Street	Separated by a Street	Not Separated by a Street	Separated by a Street	Not Separated by a Street	Separated by a Street
Residential	5′ L1	5′ L1	10′ L3	10′ L2	10′ L2	10′ L2	10' L2 w/F2 Fence	10′ L3
Commercial	10′ L3	5' L2	5′ L1	5′ L2	5′ L2	5′ L2	10′ L3	10' L2
Industrial	10' L2 w/F2 Fence	L2	L3	L2	10′ L3	L2	5′ L2	5′ L1

B. Landscaping and Screening Design Standards.

- 1. L1, General Landscaping.
 - a. Intent. The L1 standard is intended to be used where distance is the principal means of separating uses or development, and landscaping enhances the area between them. The L1 standard consists principally of groundcover plants; trees and high and low shrubs also are required.

Commented [SF23]: Recommended by the city's consulting arborist.

Commented [SF24]: Recommended by the city's consulting arborist.

Commented [LH25]: This section was added in an attempt to lessen the impact of new development adjacent to different zones. This section is very similar to the previously approved MXPD chapter that was repealed.

b. Required Materials. There are two ways to provide trees and shrubs to comply with an L1 standard. Shrubs and trees may be grouped. Groundcover plants, grass lawn, or approved flowers must fully cover the landscaped area not in shrubs and trees.

2. L2. Low Screen.

- a. The standard is applied where a low level of screening sufficiently reduces the impact of a use or development, or where visibility between areas is more important than a greater visual screen.
- b. Required Materials. The L2 standard requires enough low shrubs to form a continuous screen three feet high and ninety-five percent opaque year-round. In addition, one tree is required per thirty lineal feet of landscaped area, or as appropriate to provide a tree canopy over the landscaped area. Groundcover plants must fully cover the remainder of the landscaped area. A three-foot high masonry wall or fence at an F2 standard may be substituted for shrubs, but the trees and groundcover plants are still required.

L3. High Screen.

- a. The L3 standard provides physical and visual separation between uses or development principally using screening. It is used where such separation is warranted by a proposed development, notwithstanding loss of direct views.
- b. Required Materials. The L3 standard requires enough high shrubs to form a screen six feet high and ninety-five percent opaque year-round. In addition, one tree is required per thirty lineal feet of landscaped area, or as appropriate to provide a tree canopy over the landscaped area. Groundcover plants must fully cover the remainder of the landscaped area. A six-foot high wall or fence that complies with an F1 or F2 standard may be substituted for shrubs, but the trees and groundcover plants are still required. When applied along street lot lines, the screen or wall is to be placed along the interior side of the landscaped area.

4. Fences.

- a. F1, Partially Sight-Obscuring Fence.
 - i. Intent. The F1 fence standard provides partial visual separation. The standard is applied where a proposed use or development has little impact, or where visibility between areas is more important than a total visual screen.
 - ii. Required Materials. A fence or wall that complies with the F1 standard shall be six feet high, and at least fifty percent sight-obscuring. Fences may be made of wood, metal, bricks, masonry, or other permanent materials.
- b. F2, Fully Sight-Obscuring Fence.
 - i. Intent. The F2 fence standard provides visual separation where complete screening is needed to protect abutting uses, and landscaping alone cannot provide that separation.
 - ii. Required Materials. A fence or wall that complies with the F2 standard shall be six feet high, and one hundred percent sight obscuring. Fences may be made of wood, metal, bricks, masonry or other permanent materials
- 5. The applicant may provide landscaping and screening that exceeds the standards in this chapter provided:
 - a. A fence or wall (or a combination of a berm and fence or wall), may not exceed a height of six feet above the finished grade at the base of the fence or wall (or at the base of a berm, if combined with one), unless the approval authority finds additional height is necessary to mitigate potential adverse effects of the proposed use, or other uses in the vicinity; and landscaping and screening shall not create vision clearance hazards.
 - b. The Community Development Director may approve use of existing vegetation to fulfill landscaping and screening requirements of this chapter, if that existing landscaping provides at least an equivalent level of screening as the standard required for the development in question.
 - c. Required landscaping and screening shall be located on the perimeter of a lot or parcel. Required landscaping and screening shall not be located on a public right-of-way or private street easement.

18.13.060 - Parking areas.

A. Parking areas are to be landscaped at all perimeters.

- B. All parking areas shall provide interior landscaping for shade and visual relief.
- C. Parking lots shall have a minimum ratio of one tree per six double-loaded stalls or one tree per three single-loaded stalls (See Figure 18.13-1).

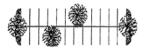




Figure 18.13-1 Parking Lot Planting Islands

- D. Planter strips (medians) and tree wells shall be used within parking areas and around the perimeter to accommodate trees, shrubs and groundcover.
- E. Planter areas shall provide a five-foot minimum width of clear planting space.
- F. Wheel stops should be used adjacent to tree wells and planter areas to protect landscaping from car overhangs.
- G. Curbed planting areas shall be provided at the end of each parking aisle to protect parked vehicles.
- H. No more than fifteen parking spaces shall be located in a row without a landscaped divider strip (See Figure 18.13-2).

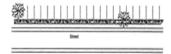


Figure 18.13-2 Parking Lot Landscape Divider Strip

18.13.070 - Assurance device.

In appropriate circumstances, the city may require a reasonable performance of maintenance assurance device, in a form acceptable to the finance department, to assure compliance with the provisions of this chapter and the approved landscaping plan.

Chapter 18.17 - SUPPLEMENTAL DEVELOPMENT STANDARDS

18.17.050 - Fences and walls.

- A. Purpose. The purpose of this section is to provide minimum regulations for fences and masonry walls, with the desired objectives of privacy and security for residents, and safety for motorists and pedestrians using the streets and sidewalks.
- B. Permits. If a fence or wall is over six feet high then a building permit will be required, and the fencing/wall must meet required setbacks.
- BC. Heights and Location.
 - 1. Fences/walls not more than six feet in height may be maintained along the side yard or rear lot lines <u>fully within</u> the property; provided, that such wall or fence does not extend into the front yard area. <u>The height of the fence/wall shall be measured from the finished grade.</u>

1-2. A fence/wall shall not exceed 42 inches high in the front yard. The front yard area is the distance between the front property line and the nearest point of the building specified in the zone districts under this title. See Figure 18.17.050.1.



Figure 18.17.050-1 Fence Heights

- C. A fence shall not exceed three and one-half feet (forty-two inches) in height in the front yard.
- D. Access. No fence/wall shall be constructed so as to:
 - 1. (1) block Block or restrict vehicular access to a dedicated alley, access or way, or
 - (2) create Create a traffic hazard by impairing or obstructing vision clearance from any driveway, alley, or access.
 - 1. Fences over three and one-half feet shall not be placed in the vision clearance area on corner lots.
- E. Prohibited Materials. Fiberglass sheeting, barbed wire, razor ribbon or other similar temporary material shall not be permitted as a fencing or wall material, unless otherwise allowed in commercial and industrial zones.
- F. Temporary Fences. Vacant property and property under construction may be fenced with a maximum six-foot high, nonview obscuring fence.
- G. Measurement of Fence and Wall Height. The height of a fence or wall shall be measured at the highest average ground level within three feet of either side of such wall or fence. In order to allow for variation in topography, the height of a required fence or wall may vary an amount not to exceed six inches; provided, however, that in no event shall the average height of such wall or fence exceed the maximum height permitted for that location.
- HG. Agriculture/Ranching (A/R) Exception. Barbed wire and electric fences shall be permitted on land classified A/R. All electric fences in such instances shall be clearly identified. Maintenance, repair and replacement of existing fences shall be governed by state law.
- $\ensuremath{\mbox{\textbf{L}}}\underline{\mbox{\textbf{H}}}$ Security fencing may be permitted with the following limitations:
 - The security fencing shall consist of not more than four strands of barbed wire located on the top of a six-foot high fence; and
 - 2. The security fencing shall be associated with a commercial or industrial development.

18.17.060 - Retaining walls.

- A. Permits required. Building permits are required for retaining walls over 4'-0" in height, and for retaining walls that support additional weight (e.g. steep slopes, buildings, parking areas). Retaining walls are measured from the bottom of the footing to the top of the wall.
- B. Drainage required behind retaining wall to relieve build-up of water pressure.

Commented [SF26]: Is the intent to have chainlink versus a solid fence, or is it to not obstruct views at corners?

Commented [SF27]: Moved measurement to "C" above.

- C. Exterior Facing Retaining Walls are those walls that are supporting fill. The exposed side is facing the neighboring property or right-of-way and the fill side is within the subject property. (Refer to Figure 18.17.060 1 Exterior Facing Retaining Walls).
 - a. When fence is atop the retaining wall, then the total height of wall and fence shall not exceed 42" (front yard) or 6'-0" (side and rear yards), or setback a distance of one foot for every foot in height of fence in excess of allowed height
 - b. When retaining wall is over 30" above grade, then guards are required if on the property line.
 - c. Retaining walls over 6'-0" in height will be subject to Design Review approval.

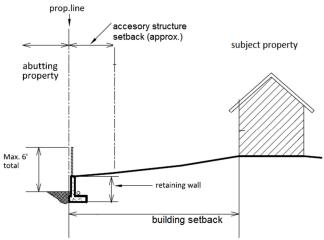


Figure 18.17.060-1 Exterior Facing Retaining Wall

- D. Interior Facing Retaining Walls are those walls that are supporting cuts. The fill side of the retaining wall is facing the neighboring property and the exposed side is facing the subject property. (Refer to Figure 18.17.060 2 Interior Facing Retaining Walls)
 - a. When fence is atop the retaining wall, then the total height of fence shall not exceed 42" (front) or 6'-0" (side and rear) depending on location, unless fence meets setbacks.
 - b. When retaining wall is over 30" above grade, then guards are required if on the property line.

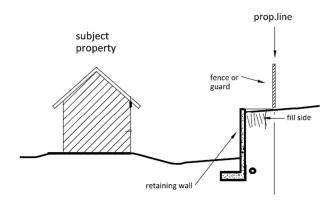


Figure 18.17.060-2 Interior Facing Retaining Wall

A.Where a retaining wall protects a cut below the natural grade and is located within a required yard, such retaining wall may be topped by a fence or wall of the same height that would otherwise be permitted at that location if no retaining wall existed. See Figure 18.17.060-1(A) Retaining Walls.



Figure 18.17.060-1 Retaining Walls

- B. Where a retaining wall contains a fill above the natural grade, and is located within a required yard, the height of the retaining wall shall be considered as contributing to the permissible height of a fence or wall at that location. A nonsight obscuring fence up to three and one-half feet in height may be erected at the top of the retaining wall for safety. See Figure 18.17.060-1(B) Retaining Walls.
- C. Where a wall or fence is located in a required yard adjacent to a retaining wall containing a fill, such wall shall be setback a distance of one foot for each one foot in height of such wall or fence. The area between the wall or fence and the retaining wall shall be landscaped and continuously maintained. See Figure 18.17.060-1(C) Retaining Walls-

Chapter 18.51 - COMPREHENSIVE PLAN AND ZONING AMENDMENTS Sections:

18.51.010 - Application and eriteria thereinfor amendments to comprehensive plan.

Any interested person, including applicants, citizens, planning commission, city council, city staff, and other agencies, may submit an application in the month of January each year for a comprehensive plan amendment. The application shall specify:

- A. A detailed statement of what is proposed and why;
- A statement of the anticipated impacts of the change, including the geographic area affected, and issues
 presented by the proposed change;
- C. An explanation of why the current comprehensive plan is deficient or should not continue in effect;
- A statement of how the proposed amendment complies with and promotes the goals and specific requirements of the growth management act;
- E. A statement of what changes, if any, would be required in functional plans (i.e., the city's water, sewer, stormwater or shoreline plans) if the proposed amendment is adopted:
- F. A statement of what capital improvements, if any, would be needed to support the proposed change which will affect the capital facilities plans of the city;
- G. A statement of what other changes, if any, are required in other city or county codes, plans, or regulations to implement the proposed change; and
- H. The application shall include an environmental checklist in accordance with the State Environment Policy Act (SEPA).

18.51.020 - Application review process for comprehensive plan.

The comprehensive plan shall be reviewed once a year as a Type IV legislative process, and in accordance with RCW 35A.63.070—073, unless there is an emergency, with the following procedure:

- A. In the months of November and December, city staff and applicants shall complete preapplication meetings;
- B. In the month of January of each year, applicants shall submit an application form containing all of the information required by Section 18.51.010 of this chapter;
- C. The city may take as much as sixty days from the closing of the application period (January thirty-first) to complete the initial review of proposals. Environmental determination requirements associated with an application may lengthen this period. In the months of February and March of each year, the city shall review all proposed changes (including any changes initiated by the city). If no amendments are received, the chairman of the planning commission shall so report to the mayor and city council, and the annual review of the comprehensive plan shall be considered completed. The city may take as much as sixty days from the closing of the application period (January thirty-first) to complete the initial review of proposals. Environmental determination requirements associated with an application may lengthen this period.

18.51.025 - Zoning code map and text and map amendments.

- A. Amendments to the zoning code text or other development regulations shall follow procedures for a Type IV decisionlegislative process-per CMC 18.55.030.G, which may be adopted by the city council at any time after public notice and hearings, and planning commission consideration and recommendations as provided by law, except as provided in this chapter with respect to the official zoning map.
- B. Requests for zoning map amendments shall follow procedures for a Type III decision, and include the following information with an application per CMC 18.55.030.C:
 - 1. An application form indicating the applicant(s), application date, property information (including address, size, zoning, and current use), specific map amendment request, and other pertinent information.
 - 2. Narrative that addresses the following criteria:
 - a. The map amendment shall be consistent with the policies and provisions of the comprehensive plan including the comprehensive plan map;
 - <u>b. The amendment shall be compatible with the uses and zoning of the adjacent properties and surrounding areas;</u>

Commented [LH28]: These revisions are to include approval criteria for map and code change amendments.

- The amendment is warranted due to changed circumstances, error, or because of a demonstrated need for additional property in the proposed zoning district;
- d. The subject property is suitable for development in conformance with zoning standards under the proposed zoning district;
- e. Adequate public facilities and services are likely to be available to serve the development allowed by the proposed zone;
- f. Specific information about the intended use and development of the property.

18.51.030 - Staff report Evaluation Criteria.

For consideration forof any proposed amendment to either the comprehensive plan, zoning code text—or, or development regulations, Fthe planning department shall prepare and submit to the planning commission a staff report which addresses evaluates the following:

- A. The issues set forth in this chapter;
- **BA**. Impact upon the City of Camas comprehensive plan and zoning code;
- CB. Impact upon surrounding properties, if applicable;
- DC. Alternatives to the proposed amendment; and
- ED. Appropriate Relevant code citations and other adopted relevant documents that may be affected by the proposed change.
- F. The SEPA checklist and determination.

The report shall include a copy of the application for each proposed amendment, any written comments on the proposals received by the department, and shall contain the department's recommendation on adoption, rejection or deferral of each proposed change; and the SEPA checklist with the determination.

18.51.040 - Notification and hearing.

Upon consideration of any amendment, modification, or alteration to the comprehensive plan<u>or zoning code</u>, the planning commission shall hold at least one public hearing on the proposed amendment. Any person can submit written comment to the department prior to the public hearing, and/or present oral testimony at the public hearing. Notice of the time, place, and purpose of such public hearing shall be published in the official newspaper of the city in accordance with CMC Section 18.55.320 Type IV-Legislative hearing process. The hearing may be continued from time to time at the discretion of the planning commission, but no additional notices need be published.

18.51.050 - Council consideration and decision.

Subsequent to planning commission review and recommendation, the city council shall consider each request for an amendment to the comprehensive plan or zoning code at a public meeting, at which time the applicant will be allowed to make a presentation. Any person submitting a written comment on the proposed change shall also be allowed an opportunity to make a responsive oral presentation. Such opportunities for oral presentation shall be subject to reasonable time limitations established by the council.

- A. At minimum, the criteria the city council shall use to make a decision on a proposed amendment are as follows:
 - 1. The application and criteria established therein;
 - 2. The staff report and recommendation;
 - 3. The planning commission recommendation;
 - 4. The public interest.
- B. The city council shall make a decision by motion, resolution, or ordinance as appropriate. The city council decision on a planning commission recommendation following a public hearing shall include one of the following actions:
 - Approve as recommended;
 - 2. Approve with additional conditions;
 - 3. Modify, with or without the applicant's concurrence;
 - 4. Deny (resubmittal is not allowed until the next year for comprehensive plan amendments);
 - 5. Remand the proposal back to the planning commission for further proceedings.

Commented [SF29]: This section is redundant as it is provided within Chapter 18.55.

DRAFT AMENDMENTS TO TITLE 18 - ZONING

Chapter 18.03 - DEFINITIONS	1
Chapter 18.05 - ZONING MAP AND DISTRICTS	
Chapter 18.07 - USE AUTHORIZATION	6
Chapter 18.09 - DENSITY AND DIMENSIONS	12
Chapter 18.11 - PARKING	16
Chapter 18.13 - LANDSCAPING	16
Chapter 18.17 - SUPPLEMENTAL DEVELOPMENT STANDARDS	20
Chapter 18.51 - COMPREHENSIVE PLAN AND ZONING AMENDMENTS	23

Chapter 18.03 - DEFINITIONS

18.03.030 - Definitions for land uses.

For the purposes of this title, the following definitions shall apply:

"Food carts/ food trucks / food delivery business" means a business in which food is primarily prepared and sold from a vehicle or trailer.. Restaurants or fast food restaurants in a permanent building are not included in this definition. Food carts are generally not allowed to conduct business within the public right-of-way and must be located on leased or owned property. For more information refer to zoning structure setbacks, uses allowed in the zone, and siting requirements at CMC Chapter 18.18 Site Plan Review.

Kennel / commercial boarding (primary use) means any premises or building in which four or more dogs or cats at least four months of age kept commercially for board, propagation or sale. Facilities for kennels / boarding must be entirely indoors, unless otherwise approved with a Type III permit.

Kennel / boarding (incidental use) means any premises or building in which four or more dogs or cats at least four months of age are kept commercially for training or board. Propagation and sale of pets may not occur as an incidental use. Facilities for the boarding of animals may occupy no more than 30 percent of the gross floor area of the primary building and must be indoors. Excessive barking may be considered cause for revocation of permit in accordance with CMC Section 9.32.050 - Public disturbance noises.

18.03.040 - Definitions for development terms.

As used in this title:

"Developed/net acreage" means the total acreage of a land use development exclusive of open space and critical areas. Developed/net acreage includes infrastructure, storm drainage facilities and lots and access easements.

"Developer" means the applicant for the proposed land use or development proposal.

"Development" within the area of special flood hazard means any manmade change to improved or unimproved real estate, including but not limited to buildings or other structures, mining, dredging, filling, grading, paving, excavation, or drilling operations, or storage of equipment or materials located within the area of special flood hazard.

"Lot" means a fractional part of divided lands having fixed boundaries, being of sufficient area and dimension to meet minimum zoning requirements for width and area. The term shall include parcels.

"Lot area" means the total square footage of a lot.

"Lot coverage" means the portion of a lot that is occupied by the principal and accessory buildings, including all projections except eaves, expressed as a percentage of the total lot area.

"Lot depth" means the horizontal distance from the midpoint of the front lot line to the midpoint of the rear lot line.

"Lot line" means the property line bounding a lot.

Lot Line, Front. "Front lot line" means, in the case of an interior lot, the lot line separating the lot from a street other than an alley, and in the case of a corner lot, the shortest lot line separating the lot from a street other than an alley.

Lot Line, Rear. "Rear lot line" means a lot line which is opposite and most distant from the front lot line. In the case of an irregular shaped lot, a line ten feet in length within the lot parallel to and most distant from the front lot line shall be considered the rear lot line for purposes of determining required setbacks. See Figure 18.03-6.

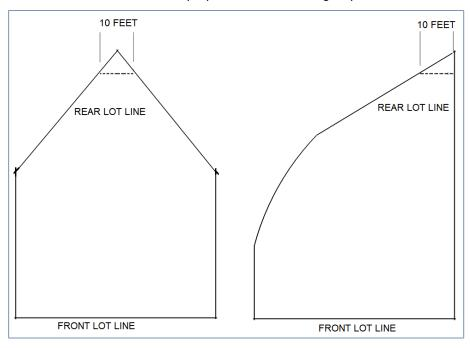


Figure 18.03-6 Rear Lot Line in the Case of an Irregular Lot

Lot Line, Side. "Side lot line" means any lot line not a front or rear lot line. See Figure 18.03-8.

"Lot width" means the horizontal distance between the side lot lines at the front of the building envelope.

Lot, Corner. "Corner lot" means a lot abutting on two intersecting streets other than an alley provided that the streets do not intersect at an angle greater than one hundred thirty-five degrees. See Figure 18.03-7.

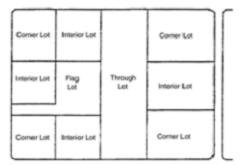


Figure 18.03-7 Lot Configuration

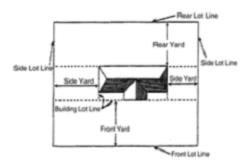


Figure 18.03-8 Yard and Lot Lines

Chapter 18.05 - ZONING MAP AND DISTRICTS

Sections:

18.05.010 - Zoning maps administration.

- A. This title shall consist of the text titled the "City of Camas Zoning Code," and that certain map or books of maps identified by the approving signatures of the mayor and the city clerk, and marked and designated as "The Zoning Map of the City of Camas," which map or book of maps shall be placed on file in the offices of the city clerk, county auditor, and other city departments. This title, and each and all of its terms and map details, is to be interpreted in light of the context of the book of maps in relationship to the comprehensive plan. In any conflict between the maps and the text of this code the text shall prevail.
- B. Zoning text and mapamendments. Amendments may be proposed by city council or by the planning commission on its own motion, or such an amendment may be proposed by an applicant or city staff pursuant to CMC Chapter 18.51 Comprehensive Plan and Zoning Amendments.
- C. Administration and Procedures. A correct copy of each amendment to the text or to the map established by this title shall be maintained on file in the offices of the city clerk and the planning official.
- D. Site Specific Rezones. A site specific rezone involves an application of an owner of a specific parcel or set of contiguous parcels that does not require modification of the comprehensive plan. Site specific rezones are decided by the hearing officer after a public hearing. The criteria for reviewing and approving a site specific rezone are as follows:
 - 1. The use or change in zoning requested shall be in conformity with the adopted comprehensive plan, the provisions of this title, and the public interest.
 - 2. The proposed zone change shall be compatible with the existing established development pattern of the surrounding area in terms of lot sizes, densities and uses.
- E. Timing and Responsibility for Updating Official Zoning Map. All amendments hereafter made to the zoning map by ordinance shall be shown on such map(s), and it shall be the responsibility of the planning official to keep the maps up to date at all times. Any amendments to the zoning map shall be made in accordance with the comprehensive plan map, as amended.

18.05.020 - Districts designated.

For the purposes of the Code, the city is divided into zoning districts designated as follows:

District	Symbol	Comprehensive
		Plan
		Designation

		· · · · · ·
Residential 15,000	R-15	Single-family Low
Residential 12,000	R-12	Single-family Medium
Residential 10,000	R-10	Single-family Medium
Residential 7,500	R-7.5	Single-family Medium
Residential 6,000	R-6	Single-family High
Multifamily-10	MF-10	Multifamily Low
Multifamily-18	MF-18	Multifamily High
Multifamily Cottage	MF-C	Overlay
Neighborhood Commercial	NC	Commercial
Community Commercial	CC	Commercial
Regional Commercial	RC	Commercial
Mixed Use	MX	Commercial
Downtown Commercial	DC	Commercial
Light Industrial	LI	Industrial
Heavy Industrial	HI	Industrial
Business Park	BP	Industrial
Light Industrial/Business Park	LI/BP	Industrial
Neighborhood Park	NP	Park
Special Use Park	SU	Park
Open space/Green space	OS	Open space I Green space

18.05.030 - Boundary determination.

Unless otherwise specified or shown on the zoning map, district boundaries are lot lines or the centerlines of streets, alleys, railroad, and other rights-of-way:

- A. Where boundaries are other than lot lines or centerlines of streets, alleys, railroad, and other rights-of-way, they shall be determined by dimensions shown on the zoning map;
- B. Where actual streets or other features on the ground vary from those shown on the zoning map, interpretations or adjustments shall be made by the planning commission;
- C. Where a district boundary line, as shown on the zoning map, divides a lot in single ownership at the time of passage of the code, the zoning district classification that has been applied to greater than fifty percent of such lot shall apply.

18.05.040 - Residential and multifamily zones.

- B. R-15 Residential-15,000. This zone is intended for single-family dwellings with a minimum density of two to three dwellings per acre. This zone will permit the rural character of a number of existing neighborhoods to be maintained. The average lot size is fifteen thousand square feet.
- C. R-12 Residential-12,000. This zone is intended for single-family dwellings with densities of three to four dwelling units per acre. This zone is designated for areas with steep topography for greater flexibility in site layout, and where potential hazards do not exist. The average lot size is twelve thousand square feet.
- D. R-10 Residential-10,000. This zone is intended for single-family dwellings with densities of four to five dwellings per acre. This zone is intended to be zoned near low density residential districts, and where potential natural hazards do not exist. The average lot size is ten thousand square feet.
- E. R-7.5 Residential-7,500. This zone is intended for single-family dwellings with densities of five to six dwellings per acre. This zone should have less slope than lower density zones, and be adjacent to existing high density residential districts. The average lot size is seven thousand five hundred square feet.

- F. R-6 Residential-6,000. This zone is intended for single-family dwellings with densities of six to seven dwellings per acre. The slope of property is less than other lower density residential zones. This zone serves a transition to multifamily or commercial zones. The average lot size is six thousand square feet.
- H. MF-10 Multifamily Residential. This zone provides for a diversity of dwellings such as duplexes, triplexes, fourplexes, rowhouses, and apartment complexes, with a density of up to ten units per acre. It is desirable for this zone to be adjacent to parks and multi-modal transportation systems. This zone can also serve as a transition between commercial and residential zones.
- I. MF-18 Multifamily Residential. These zones are intended to provide for dwellings such as rowhouses and apartment complexes. It is desirable for these zones to be adjacent to parks and multi-modal transportation systems. These zones also serve as a transition between commercial and residential zones.
- J. MF-C Cottage. This is an overlay zone, which is intended to increase the housing supply and style choices for smaller, single-level dwellings. It is desirable that cottages are designed to include unique architectural elements such as a front porch, steep-pitch gable roof, and a recessed garage; and to accommodate those with mobility impairments. This overlay zone may be utilized within multi-family zones only, and upon approval of a zoning district change.

18.05.050 - Commercial and industrial zones.

The purpose of the commercial, industrial, and high technology zones are to provide services and employment primarily to residents. These areas are zoned according to the services they provide. As a result, each zone has different characteristics as summarized below:

- A. NC Neighborhood Commercial. This zone provides for the day-to-day needs of the immediate neighborhood. This zone is intended to be small, but fairly numerous throughout the city. Convenience goods (e.g., food, drugs and sundries), along with personal services (e.g., dry cleaning, barbershop or beauty shop), are common goods and services offered.
- B. CC Community Commercial. This zone provides for the goods and services of longer-term consumption, and tend to be higher-priced items than the neighborhood commercial zone district. Typical goods include clothing, hardware and appliance sales. Some professional services are offered, e.g., real estate office or bank. Eating and drinking establishments may also be provided. This zone tends to vary in size, but is larger than the neighborhood commercial zone.
- C. RC Regional Commercial. This zone provides apparel, home furnishings, and general merchandise in depth and variety, as well as providing services for food clusters and some recreational activities. Regional commercial is the largest of the commercial zones and is designed to serve the region or a significant portion of the region's population.
- D. DC Downtown Commercial. This zone is designated as a large community commercial area, providing a large range of goods and services. This area is designed to promote commercial diversification to serve the immediate residential and office uses in the surrounding areas. Compact development is encouraged that is supportive of transit and pedestrian travel, through higher building heights and floor area ratios than those found in other commercial districts.
- E. LI Light Industrial. This zone provides for uses that are more compatible with commercial, residential, or multifamily uses. Typical uses in this zone include assembly and manufacturing of electronic and precision instruments. More intensive industry, e.g., metal fabrication, is excluded.
- F. LI/BP Light Industrial/Business Park. This zone provides for uses such as, offices related to industrial usage, research and development, limited commercial, and associated warehousing uses, including the provision of employee recreation opportunities. Development in campus-like setting with generous landscaping, well-designed buildings and near major traffic corridors is anticipated.
- G. HI Heavy Industrial. This zone provides for a wide range of industrial and manufacturing uses. Types of activities in this zone include assembly, manufacturing, fabrication, processing, bulk handling and storage, research facilities, associated warehousing, and heavy trucking.
- H. MX Mixed Use. This zone provides for a wide range of commercial and residential uses. Compact development is encouraged that is supportive of transit and pedestrian travel.

18.05.060 - Overlay zones/special planning areas.

Overlay zones implement the goals and values expressed in the comprehensive plan. Uses within this area may be subject to standards which deviate from those in the primary zone.

18.05.070 - Park zoning.

The park zoning districts provide recreation and open space functions for the long-term benefit and enjoyment of city residents, adjacent neighborhoods and visitors. These districts apply only to land held in public trust.

Chapter 18.07 - USE AUTHORIZATION

Sections:

18.07.010 - Establishment of uses.

The use of a property is defined by the activity for which the building or lot is intended, designed, arranged, occupied or maintained. The use is considered permanently established when that use will, or has been, in continuous operation for a period exceeding sixty days. A use which will operate for less than one hundred eighty days is considered a temporary use, and shall be governed by Chapter 18.47 "Temporary Use Permits." All applicable requirements of this code, or other applicable state or federal requirements, shall govern a use located in the city.

18.07.020 - Interpretation of land use tables.

The land use tables in this chapter determine whether a specific use is allowed in a zone district. The zone district is located on the vertical column and the specific use is located on the horizontal rows of these tables.

- A. If the letter "X" appears in the box at the intersection of the column and the row, the use is not allowed in that district, except for certain temporary uses.
- B. If the letter "P" appears in the box at the intersection of the column and the row, the use is allowed in that district subject to review procedures in accordance with CMC Chapter 18.55 "Administration and Procedures."
- C. If the letter "C" appears in the box at the intersection of the column and the row, the use is allowed subject to the conditional use review procedures specified in Chapter 18.43 "Conditional Use Permits," and the general requirements of the Camas Municipal Code.
- D. If the letter "T" appears in the box at the intersection of the row, the use is temporarily permitted under the procedures of Chapter 18.47 "Temporary Use Permits." Other temporary uses not listed may be authorized as provided in Chapter 18.47.
- E. If a number appears in a box at the intersection of the column and the row, the use is subject to the requirements specified in the note corresponding with the number immediately following the table.
- F. Uses accessory to a use permitted or conditionally permitted in any zone may be authorized subject only to those criteria and/or processes deemed applicable by the head of the planning department.
- G. If a use is not listed under either Section 18.07.030 Table 1 or 18.07.040 Table 2, and is not an accessory or temporary use, then the use shall be subject to a zoning code text amendment. Notwithstanding a zoning code text amendment, the community development director may determine whether a proposed land use not specifically listed in a land use table is allowed in a zone. The director shall take into consideration the following when making a determination:
 - 1. Whether or not the proposed use in a particular zone is similar impact to other permitted or conditional uses or is compatible with other uses; and
 - 2. Whether or not the proposed use is consistent with the zone's purpose.

A use listed in one table but not the other shall be considered a prohibited use in the latter.

18.07.030 - Table 1—Commercial and industrial land uses.

KEY: P = Permitted Use C = Conditional Use X = Prohibited Use T = Temporary Use

Zoning Districts	NC	DC	СС	RC	MX	ВР	LI/BP	LI	н
Commercial Uses		<u> </u>							
Animal kennel, commercial boarding ⁶	Х	Х	Х	P ¹¹	Х	P 11	Х	P ¹¹	P ¹¹
Animal shelter ⁶	X	Х	Х	С	X	С	X	С	Р
Antique shop ⁶	Р	Р	Р	Р	Р	С	Х	Х	P
Appliance sales and service ⁶	Х	P	Р	P	P	Р	X	С	Р
Automobile repair (garage) ⁶	X	P	C	P	X	P	X	P	 Р
Automobile sales, new or used ⁶	X	P	X	P	X	P	X	P	Р
Automobile service station ⁶	X	P	C	P	X	P	X	P	<u>.</u> Р
Automobile wrecking ⁶	X	X	X	X	X	X	X	Х	C
Bakery (wholesale) ⁶	X	X	X	P	X	P	P 5	P	 P
Bakery (retail) ⁶	P	Р	P	P	P	P	P ⁵	Р	P
Banks, savings and loan	X	P	P	P	P	P	P ⁵	P	<u>.</u> Р
Barber and beauty shops ⁶	P	P	P	P	P	P	P ⁵	P	P
Boat building ⁶	X	X	X	C	X	C	X	c	Р
Boat repair and sales ⁶	X	P	X	Р	X	Р	X	Р	Р
Book store ⁶	C	P	P	P	P	P	P 5	Р	Р
Bowling alley/billiards ⁶	X	Р	X	Р	Р	P	X	Р	Р
Building, hardware and garden supply store ⁶	X	P	C	P	P	P	X	P	Р
Bus station ⁶	X	С	С	P	C	P	X	P	P
Cabinet and carpentry shop ⁶	X	Р	C	P	C	P	P 5	Р	P
Candy; confectionery store ⁶	P	P	Р	P	Р	P	P 5	P	P
Cultury, controlled y store								•	•
Cemetery ⁶	Х	Х	Х	С	Х	Х	Х	С	Р
Clothing store ⁶	С	Р	Р	Р	Р	Р	Х	Р	Р
Coffee shop, cafe ⁶ or kiosk	Р	Р	Р	Р	Р	Р	P ⁵	Р	Р
Convention center ⁶	Х	Р	Х	С	С	Р	Р	С	Х
Day care center ⁶	С	Р	Р	С	Р	С	P ⁵	С	С
Day care, adult	Р	Р	Р	Р	Р	Р	Р	Р	Р
Day care, family home ⁶	Р	Р	Р	Р	Р	Х	P ⁵	Р	Χ
Day care, mini-center ⁶	Р	Р	Р	Р	Р	Р	P ⁵	Р	Χ
Delicatessen (deli) ⁶	Р	Р	Р	Р	Р	Р	P ⁵	Р	Р
Department store ⁶	Х	Р	С	Р	Р	Р	Х	Р	Χ
Electric vehicle battery charging station and rapid charging	Р	Р	Р	Р	Р	Р	Р	Р	Р
stations							p 5	_	
Equipment rental ⁶	C	Р	С	С	С	Р	·	Р	Р
Feed store ⁶	X	P	C	Р	C	Р	P	Р	Р
	X	X	X	Р	X	С	Х Р ⁵	Р	Р
Fitness center/sports club ⁶	X	Р		Р	Р	P		P	P
Funeral home ⁶	X	Р	С	Р	Р	X	Х Р ⁵	X	X
Florist shop ⁶	P	Р	P	Р	Р	Р	-	Р	X
Food cart/ Food truck / Food delivery business ⁶	С	Р	С	Р	С	Р	C	Р	X
Furniture repair; upholstery ⁶	X	Р	С	Р	Р	Р	X	Р	P
Furniture store ⁶	X	Р	С	Р	P	Р	X	Р	X
Gas/fuel station ⁶	X	Р	С	Р	X	Р	X	Р	Р
Gas/fuel station with mini market ⁶	X	Р	С	Р	X	P	X	Р	P
Grocery, large scale ⁶	X	Р	С	Р	Р	C ₈	X	Р	Р
Grocery, small scale ⁶	P	Р	С	Р	P	Р	Х	Р	Р

Zoning Districts	NC	DC	СС	RC	MX	ВР	LI/BP	LI	НІ
Grocery, neighborhood scale ⁶	Р	Р	Р	Р	P	Р	P 5	P	Х
Hospital, emergency care ⁶	X	C	P	P	Р	P	X	Р	X
Hotel, motel ⁶	X	С	С	P	P	P	X	P	X
Household appliance repair ⁶	X	P	С	P	Р	P	X	Р	P
Industrial supplies store ⁶	X	Р	X	С	C	С	X	C	P
Laundry/dry cleaning (industrial)	X	X	X	Р	X	Х	X	P	P
Laundry/dry cleaning (madstrial) Laundry/dry cleaning (retail) 6	P	P	P	Р	P	P	P 5	P	Р
Laundry (self-serve)	P	P	P	P	<u>'</u> Р	P	X	- Р	P
Liquor store ⁶	X	P	С	Р	С	С	X	С	С
Machine shop ⁶	X	X	С	С	C	С	P 5	C	P
Marijuana processor	X	X	X	Х	X	Х	X	X	X
Marijuana producer	X	X	X	X	X	X	X	X	X
Marijuana retailer	X	X	X	X	X	X	X	X	X
Medical or dental clinics (outpatient) ⁶	C	^ P	P	P	^ 	P	P ⁵	^ P	P
Mini-storage/vehicular storage ⁶	X	X	C	C	X	P	X	P	P
Manufactured home sales lot ⁶	X	X	X	P	X	X	X	P	P
Newspaper printing plant ⁶	X	_ ^ _ P	C	C	X	X	X	P	P
Nursery, plant ⁶	X	P	С	С	C	C	X	C	P
Nursing, rest, convalescent, retirement home ⁶	C	Р	P	Р	P	Х	X	Х	X
Office supply store ⁶	X	P	P	P	P	X	P 5	^	P
Pawnshop ⁶	X	X	X	Х	X	X	Х	С	С
Parcel freight depots ⁶	X	P	X	P	X	P	P 5	P	P
Pet shops ⁶	X	P	P	P	^ 	P	X	P	С
Pharmacy ⁶	X	P	P	P	P	P	P 5	P	P
Photographic/electronics store ⁶	X	P	P	P	P	P	P 5	P	P
Plumbing, or mechanical service ⁶	X	X	X	P	C	P	X	P	P
Printing, binding, blue printing ⁶	C	_ ^ _ P	P	P	P	P	P ⁵	P	Р
Professional office(s) ⁶	С	P	P	P	P P	P	P	P P	P
Public agency ⁶	С	P	P	P	P	P	P	P	P
Real estate office ⁶	С	P	P	P	P	P	T	P	P
	X	X	X	X	X	X	X	D P	P D
Recycling center ⁶ Recycling collection point ⁶	Tor	P	Tor	Tor		C	P 5	P	P
Recycling collection point	C	P	C	C	C			Р	1
Recycling plant ⁶	X	Х	X	X	Х	Х	X	С	Р
Research facility ⁶	X	P	C	C	X	P	P	P	P
Restaurant ⁶	C	P	P	P	C	P	P 5	P	P
Restaurant, fast food ⁶	X	P	C	P	C	P	P 5	P	P
Roadside produce stand ⁶	T	T	T	T	С	X	T	T	T
Sand, soil, gravel sales and storage ⁶	X	X	X	X	X	X	X	C	P
Second-hand/consignment store ⁶	C	P	P	P	^ 	P	X	P	P
Sexually oriented business 1,5	X	X	X	X	X	X	P	X	X
Shoe repair and sales ⁶	P	P	P	P		P	X		P
Smoke shop/head shop ⁹	X	X	P	P	X	X	X		X
	P		-					X	P
Stock broker, brokerage firm	P	Р	Р	Р	Р	Р	Р	Р	
Specialty goods production (e.g. brew pub) Taverns ⁶	<u> </u>	Р	P	Р	P	Р	P	P	Р
	X	Р	С	Р	С	Р	X	Р	Р
Theater, except drive-in ⁶	X	Р	С	Р	Р	Р	X	Р	Р

Zoning Districts	NC	DC	СС	RC	МХ	ВР	LI/BP	LI	НІ
Truck terminals ⁶	Х	С	Х	С	Х	Х	X	С	Р
Veterinary clinic ⁶	X	P	C	P	P	P	X	P	P
		•		·	•	•			•
Warehousing, wholesale and trade ⁶	Х	Х	Х	С	С	Р	p 5	P	P
Warehousing, bulk retail ⁶	X	X	X	С	С	X	X	P	P
Manufacturing and/or processing of the following:		<u> </u>	<u> </u>			<u> </u>	X	<u> </u>	<u> </u>
Cotton, wool, other fibrous material	Х	Х	Х	Х	Х	Р	Х	Р	Р
Food production or treatment	X	X	X	C	C	P	X	P	С
Foundry	X	X	X	X	X	Х	X	С	С
Furniture manufacturing	X	P	X	X	C	C	X	Р	Р
Gas, all kinds (natural, liquefied)	X	Х	X	X	X	Х	X	Х	С
Gravel pits/rock quarries	X	X	X	X	X	X	X	C	Р
Hazardous waste treatment—Off-site	X	X	X	X	X	X	X	Х	Р
Hazardous waste treatment—On-site	X	X	X	X	X	X	X	X	Р
Junkyard/wrecking yard	X	X	X	X	X	X	X	X	С
Metal fabrication and assembly	X	X	X	X	X	C	X	X	P
Hazardous waste treatment—On-site	X	X	X	X	X	Х	X	X	Р
Paper, pulp or related products	X	X	X	X	X	X	X	X	P
Signs or other advertising structures	X	X	X	C	C	C	P	C	Р
Electronic equipment	X	P	X	X	X	Х	P	P	P
Industrial Uses								'	
High-tech industry	Х	Р	Х	Х	Р	Р	P 2	Х	Х
Manufacturing of miscellaneous goods (e.g. musical	X	X	X	X	С	Х	X	P	P
instruments, toys, vehicle parts)	_ ^	^	^	^		_ ^	^	'	•
Optical goods	Х	С	С	С	С	P	P ⁵	Р	Р
Packaging of prepared materials	X	Х	С	Р	С	С	p 5	С	Р
Scientific and precision instruments	X	P	X	X	Х	P	P	P	P
Recreational, Religious, Cultural Uses		<u> </u>				<u> </u>	<u> </u>	'	'
Auditorium ⁶	С	Р	Р	Р	Р	Р	Х	Р	Р
Community club ⁶	С	Р	P	P	Р	P	X	Р	Р
Church ⁶	D	D	D	D	D	P	X	D	P
Golf course/driving range ⁶	Р	Х	P	P	Х	P	P 5	Р	Р
Library ⁶	С	P	P	P	P	P	X	P	P
Museum ⁶	С	Р	Р	Р	Р	Р	X	Р	Р
Recreational vehicle park ⁶	X	Х	X	С	Х	X	X	P	P
Open space ⁶	P	P	P	P	P	P	P	Р	Р
Park or playground	P	P	P	P	P	P	P	P	P
Sports fields ⁶	С	X	Р	Р	P	Р	X	Р	Р
Trails	P	P	P	P	P	P	P	P	P
Educational Uses		<u> </u>			"		<u> </u>		<u> </u>
College/university ⁶	Р	Р	Р	Р	P	Р	Х	Р	Р
Elementary school ⁶	P	P	P	P	P	P	X	P	Р
Junior or senior high school ⁶	P	P	P	P	P	P	X	P	P
Private, public or parochial school ⁶	P	P	P	P	P	P	X	Р	P
Trade, technical or business college ⁶	P	P	P	P	P	P	P	P	P
Residential Uses in Commercial and Industrial Zones	۲	P	P	P	P	P	P	P	1
Adult family home	С	D	Р	Х	Р	Х	Х	Х	Х
Audit family fithing		P	۲	Λ.	۲ ا	Λ.	Λ	Λ.	Λ.

Zoning Districts	NC	DC	СС	RC	MX	ВР	LI/BP	LI	НІ
Assisted living	С	Р	Р	X/P 10	Р	Х	Х	Х	Х
Bed and breakfast	Р	Р	Р	Х	Р	Х	Х	Χ	Х
Designated manufactured home	Х	Х	Х	Х	Р	Х	Х	Χ	Х
Duplex or two-family dwelling	X	C/P 7	X	X	Р	X	X	Χ	X
Group home	С	Р	Р	Х	Р	Х	Х	Χ	Х
Home occupation	Р	Р	Р	X/P	Р	Х	Х	Х	Х
Housing for the disabled	Р	Р	Р	X/P	Р	Х	Х	Х	Х
Apartment, row houses, multifamily development	Х	C/P 7	X/P 10	X/P	С	Х	Х	Х	Х
Residence accessory to and connected with a business	Р	Р	Р	X/P	Р	Х	Х	Х	Х
Single-family dwelling	Х	Х	Х	Х	Р	Х	Х	Χ	Х
Communication, Utilities and Facilities									
Electrical vehicle infrastructure	Р	Р	Р	Р	Р	Р	Р	Р	Р
Wireless communications facility	Refer to Chapter 18.35								
Facilities, minor public	Р	Р	Р	Р	С	Р	Р	С	Р
Facility, essential ⁶	Х	Х	С	С	С	С	Р	С	С
Railroad tracks and facilities ⁶	С	Х	С	С	С	Х	Х	С	С
Temporary Uses									
Temporary sales office for a development ⁴	Т	Т	Т	Т	Т	Т	Т	Т	Т

Notes:

- 1. See CMC Chapter 5.36 Sexually Oriented Businesses for additional regulations for siting sexually oriented business facilities.
- 2. Similar uses are permitted in the zone district only at the discretion of the community development director or designee.
- 3. Reserved.
- 4. See CMC Chapter 18.47 "Temporary Uses" for additional regulations.
- 5. See secondary use provisions of LI/BP zone.
- 6. See CMC Chapter 18.19 "Design Review" for additional regulations. CMC Chapter 18.19 is not applicable to development in the LI/BP zone.
- 7. Residential uses may be outright permitted if part of a mixed use building, where residential use is not located on the ground level; otherwise it shall be a conditional use.
- 8. If grocery store is less than one hundred thousand square feet then use is outright permitted. If one hundred thousand square feet or over then a conditional use permit is required.

- 9. A. Must be sited a minimum one thousand feet of the perimeter of the grounds of any elementary or secondary school, playground, recreation center or facility, child care center, public park, public transit center, or library, or game arcade to which is not restricted to persons twenty-one years or older as defined in WAC 314-55-010 on June 20, 2015;
- B. The business shall post clear signage in a conspicuous location near each public entrance stating no person under the age of twenty-one may enter the premises; and
- C. No smoke shop/head shop subject to this note shall be located within five miles of an existing lawfully established smoke shop/head shop. All measurements under (A) and (C) shall be measured from the nearest property line of the property on which the use is proposed to the nearest property line of an existing business utilizing Clark County GIS.
- 10. Allowed as approved in a mixed use planned development (MXPD) overlay area.
- 11. Conditional use permit is required if facilities for kennels are proposed outdoors.

18.07.040 - Table 2—Residential and multifamily land uses.

KEY: P=Permitted Use C=Conditional Use X = Prohibited Use T = Temporary Use

Authorized Uses in Residential and Multifamily Zones

	R	MF
Residential Uses		
Adult family home, residential care facility, supported living arrangement, or housing for the disabled 1	Р	Р
Apartments	P 2	Р
Assisted living 1	С	Р
Designated manufactured homes	Р	Р
Duplex or two-family dwelling	С	Р
Manufactured home	X	Χ
Manufactured home park	X	С
Nursing, rest, convalescent, retirement home 1	С	Р
Residential attached housing for three or more units (e.g., rowhouses)	X / P 2	Р
Single-family dwelling (detached)	Р	Р
Incidental Uses		
Accessory dwelling unit	Р	Р
Animal training, kennel, boarding	X	С
Day care center 1	С	Р
Day care, family home	Р	Р
Day care, minicenter 1	С	Р
Electric vehicle battery charging station and rapid charging stations	Р	Р
Gardening and horticulture activities	Р	Р
Home occupation	Р	Р
Bed and breakfast 1	С	С
Recreation/Religious/Cultural		
Church 1	С	С
Community clubs, private or public 1	С	С
Library 1	С	С
Museum 1	С	С
Open space 1	Р	Р
Public or semi-public building 1	С	С
Park or playground	Р	Р
Sports fields 1	С	С
Trails	Р	Р

	R	MF
Educational Uses		
Private, public or parochial school 1	С	С
Trade, technical, business college 1	X	С
College/university 1	X	X
Communication and Utilities		
Wireless communication facility	Refer to 0	Chapter
	18.35	
Facilities, minor public	C	С
Public utilities, minor	C	С
Pumping station 1	С	С
Railroad tracks and facilities 1	C	С
Temporary Uses		
Sales office for a development in a dwelling 1, 4	T	Т
Sales office for a development in a trailer 3, 4	Т	Т

Notes:

- 1. See Chapter 18.19 "Design Review" for additional regulations.
- 2. Permitted in the R zones as part of a planned development only.
- 3. Site plan review required per CMC Section 18.18.020(A)(1).
- 4. Notwithstanding the time limitations of a temporary use, a sales office proposed and approved through a Type III application may be approved with a longer time frame than one hundred eighty days.

Chapter 18.09 - DENSITY AND DIMENSIONS

18.09.030 - Table 1—Density and dimensions for commercial and industrial zones.

		,						—	
	NC	DC	CC	RC	MX	LI	ВР	ні	LI/BP Note
Bulk Regulations									
Maximum Density (dwelling units/net acre)	n/a	None	n/a	n/a	24	n/a	n/a	n/a	n/a
Minimum lot area (square feet)	5,000	None	None	None	1,800	10,000	½ acre	None	10 acres
Minimum lot width (feet)	40	None	None	None	None	100	100	None	Not specified
Minimum lot depth (feet)	40	None	None	None	None	None	100	None	Not specified
Setbacks: Commercial an flanking street, then the		-			-		g street o	f a corner	lot. If along
Minimum front yard (feet)	15	None	None	None	Note 3	Not specified	15	None	5' per 1 foot of building height

	NC	DC	СС	RC	MX	LI	ВР	HI	LI/BP Note
									(200' minimum)
Minimum side yard (feet)	None/ 10 Note 1	None	None	None	10'	15' or 25' if abutting a residential area	15	None	100' for building; 25' for parking
Minimum rear yard (feet)	None	None	None	None	25'	25′	50	None	100' for building; 25' for parking area
Lot Coverage									
Lot coverage (percentage)	85%	None	None	None	1 story (60%) 2 stories or more (50%)	70%	50%	None	1 story (30%) 2 stories (40%) 3 stories (45%)
Building Height									
Maximum building height (feet)	2.5 stories; or 35	None	None	None	None	acre or less: 35' 1 to 2 acres: 45' 2 acres or more: 60'	None	None	60

Notes:

- 1. If along a flanking street of corner lot.
- 2. The densities and dimensions in the LI/BP zone may be reduced under a planned industrial development. See Chapter 18.21 Light Industrial/Business Park.
- 5. Existing non-conforming residential dwelling units shall satisfy the setbacks of CMC Section 18.09.040 Table 1, based on comparable lot size.
- 3. Maximum setback at front building line is ten feet.

18.09.040 - Table 1—Density and dimensions—Single-family residential zones.

Density and Dimensions for Single-family Residential Zones ¹

	R-6	R-7.5	R-10	R-12	R-15	
·	A. Stan	dard New Lo	ots			
Maximum density (dwelling units/net acre)	7.2	5.8	4.3	3.6	2.9	
Average lot area (square feet) 5	6,000	7,500	10,000	12,000	15,000	
Minimum lot size (square feet)	4,800	6,000	8,000	9,600	12,000	
Maximum lot size (square feet) ⁴	9,000	12,000	14,000	18,000	24,000	
Minimum lot width (feet)	60	70	80	90	100	
Minimum lot depth (feet)	90	90	100	100	100	
Maximum building lot coverage	40%	40%	35%	30%	30%	
Maximum building height (feet) ³	35	35	35	35	35	
	B. Densit	y Transfer Lo	ots ¹			
Maximum density (dwelling units/net acre	7.2	5.8	4.3	3.6	2.9	
Minimum lot size (square feet)	4,200	5,250	7,000	8,400	10,500	
Maximum lot size (square feet) ⁴	7,200	9,000	12,000	14,400	18,000	
Minimum lot width (feet) ¹	50	60	60	70	80	
Minimum lot depth (feet) ¹	80	80	90	90	100	
Maximum building lot coverage	40%	40%	40%	35%	35%	
Maximum building height (feet) 3	35	35	35	35	35	

18.09.040 - Table 2—Building setbacks for single-family residential zones.

Setbacks based on average lot sizes (not zone specific) ²	Up to 4,999 sq. ft.	5,000 to 11,999 sq. ft.	12,000 to 14,999 sq. ft.	15,000 or more sq. ft.
Minimum front yard (feet)	20	20	25	30
Minimum side yard and corner lot rear yard (feet)	5	5	10	15
Minimum side yard flanking a street (feet)	15	20	25	30
Minimum rear yard (feet)	20	25	30	35
Minimum lot frontage on a cul-de-sac or curve (feet)	25	30	35	40

Notes to Tables 1 and 2:

- 1. For additional density provisions, see CMC Sections 18.09.060 through 18.09.180.
- 2. Setbacks must be consistent with average lot sizes of the development in which it is located. Notwithstanding the setbacks requirements of this chapter, setbacks and/or building envelopes clearly established on an approved plat or development shall be applicable.
- 3. Maximum building height: three stories and a basement, not to exceed height listed.
- 4. For parcels with an existing dwelling, a one time exception may be allowed to partition from the parent parcel a lot that exceeds the maximum lot size permitted in the underlying zone. Any further partitioning of the parent parcel or the oversized lot must comply with the lot size requirements of the underlying zone.

- 5. Average lot area is based on the square footage of all lots within the development or plat. The average lot size may vary from the stated standard by no more than five hundred square feet.
- 6. The maximum building lot coverage for single-story homes may be up to forty-five percent in R-6 and R-7.5 zones, and forty percent in R-10 and R-12 zones. To qualify for increased lot coverage, a single-story home cannot include a basement or additional levels.

18.09.050 – Table 1 Density and dimensions for multifamily residential zones.

	MF-10	MF-18	MF-C Overlay					
Density								
Maximum density (dwelling units per net acre)	10	18	24					
Minimum density (dwelling units per net acre)	6.0	6.0	6.0					
		Star	ndard lots					
Minimum lot area (square feet)	3,000	2,100	None					
Minimum lot width (feet)	36	26	None					
Minimum lot depth (feet)	70	60	None					
Maximum gross floor area (GFA) per dwelling unit (square feet)	No max	No max	1,000 Note 4					
		Se	etbacks					
Minimum front yard/at garage front (feet)	15/20	10/20	0/20					
Minimum side yard (feet)	3 Note 1	3 Note 1	0 / If abutting R-zone than setback is 10'					
Minimum side yard, flanking a street (feet)	15	15	15					
Minimum rear yard	10	10	0 / If abutting R-zone than setback is 10'					
		Lot	coverage					
Maximum building lot coverage	55%	65%	Building coverage is limited by a minimum of 200 sq. ft. of useable yard adjacent to each dwelling unit.					
			ing height					
Maximum building height (feet)	35 Note 2	45 Note 2	18 Note 3					

Table 3 Notes:

- 1. The non-attached side of a dwelling unit shall be three feet, otherwise a zero-lot line is assumed.
- 2. Maximum building height: three stories and a basement but not to exceed height listed above.
- 3. Maximum building height: one story and a basement but not to exceed height listed above.
- 4. GFA in this instance does not include covered porches or accessory structures as defined per CMC 18.17.040.

18.09.140 - Front yard—Exception.

A. Commercial and Industrial Districts. For a lot in a NC, CC, RC, LI or HI district proposed for commercial or industrial development, which is across a street from a residential (R) zone, the yard setback from the street shall be fifteen feet.

B. Sloping Lot in any Zone. If the natural gradient of a lot from front to rear along the lot depth line exceeds an average of twenty percent, the front yard may be reduced by one foot for each two percent gradient over twenty percent. In no case under the provisions of this subsection shall the setback be less than ten feet. The front of a garage shall not be closer than 18 feet from the back of the sidewalk.

Chapter 18.11 - PARKING

Sections:

18.11.020 - Design.

The design of off-street parking shall be as follows:

- A. Ingress and Egress. The location of all points of ingress and egress to parking areas shall be subject to the review and approval of the city.
- B. Backout Prohibited. In all commercial and industrial developments and in all residential buildings containing five or more dwelling units, parking areas shall be so arranged as to make it unnecessary for a vehicle to back out into any street or public right-of-way.
- C. Parking Spaces—Access and Dimensions. Adequate provisions shall be made for individual ingress and egress by vehicles to all parking stalls at all times by means of unobstructed maneuvering aisles.
 - 1. Off-street parking space dimensions shall be as follows or as otherwise approved by the director:
 - a. Standard spaces shall be a minimum of 9.0 feet in width;
 - b. Standard spaces shall be a minimum of 18.0 feet in length.
 - 2. Aisle width dimensions shall be as follows or as otherwise approved by the director:
 - a. One-way aisle width shall be 15 feet
 - b. Two-way aisle width shall be 24 feet
- D. Small Car Parking Spaces. A maximum of thirty percent of the total required parking spaces may be reduced in size for the use of small cars, provided these spaces shall be clearly identified with a sign permanently affixed immediately in front of each space containing the notation "compacts only." Spaces designed for small cars may be reduced in size to a minimum of eight feet in width and fifteen feet in length. Where feasible, all small car spaces shall be located in one or more contiguous areas and/or adjacent to ingress/egress points within parking facilities. Location of compact car parking spaces shall not create traffic congestion or impede traffic flows.

Chapter 18.13 - LANDSCAPING

Sections:

18.13.010 - Purpose.

The purpose of this chapter is to establish minimum standards for landscaping in order to provide screening between incompatible land uses, minimize the visual impact of parking areas, provide for shade, minimize erosion, and to implement the comprehensive plan goal of preserving natural beauty in the city.

18.13.020 - Scope.

Landscaping standards shall apply to all new multifamily, commercial, industrial, governmental uses, including change of use, and parking lots with greater than four spaces, and any development that is subject to Design Review (Refer to Chapter 18.19 Design Review). For conditional uses permitted in residential and multifamily districts, such as churches, schools, civic organizations, etc., the standards for landscaping will be the same as the landscaping standards in community commercial zones.

18.13.030 - Expansion.

In a case where a site expands, landscaping shall be provided only for the percentage of expansion.

18.13.040 - Procedure.

Detailed plans for landscaping shall be submitted with plans for building and site improvements. Included in the plans shall be type and location of plants and materials.

18.13.050 - Landscaping standards.

- A. The property owner shall be responsible for any future damage to a street, curb, or sidewalk caused by landscaping.
- B. Landscaping shall be selected and located to deter sound, filter air contaminants, curtail erosion, minimize stormwater run-off, contribute to living privacy, reduce the visual impacts of large buildings and paved areas, screen, and emphasize or separate outdoor spaces of different uses or character. The required landscaping must be a combination of trees, shrubs, and ground cover to achieve these purposes.
- C. Minimum landscaping as a percent of gross site area shall be as follows:

Zone	Percent of Landscaping Required
HI	20%
RC, LI	15%
CC	15%
MX	15%
NC, MF	10% on lots less than 10,000 square feet; 15% on lots greater than 10,000 square feet
ВР	(see Section 18.37.040 "Landscaping standards")
LI/BP	(see Section 18.21.070 "Landscaping standards")
Parking lots	(see Section 18.13.060 of this chapter)

- D. Deciduous trees shall have straight trunks, be fully branched, have a minimum caliper of two inches, be equivalent to a fifteen-gallon container size, and be adequately staked for planting.
- E. Evergreen trees shall be a minimum of five feet in height, fully branched, and adequately staked for planting.
- F Shrubs shall be a minimum of five-gallon pot size. Upright shrubs shall have a minimum height at planting of eighteen inches. Spreading shrubs at planting shall have a minimum width of eighteen inches (smaller shrub sizes may be approved where it is more appropriate within a particular landscape plan).
- G Ground cover, defined as living material and not including bark chips or other mulch, shall at planting, have a maximum spacing of twelve inches on center for flats, and a maximum twenty-four inches on center between mature plants from containers of one gallon or larger.
- H. Appropriate measures shall be taken, e.g., installation of irrigation system, to assure landscaping success. If plantings fail to survive, it is the responsibility of the property owner to replace them.
- I. Required trees, as they grow, shall be pruned in accordance with the International Society of Arboriculture. The pruned tree will provide at least eight feet of clearance above sidewalks and twelve feet above street roadway surfaces.
- J. Existing trees may be used as street trees if there will be no damage from the development which will kill or weaken the tree. Sidewalks of variable width and elevation may be utilized to save existing street trees, subject to approval by the city.
- K. Vision clearance hazards shall be prohibited.
- L. Street trees and other required landscaping which dies or is removed, must be replaced within one year of death or removal. Replacement street trees may be an alternative species from the city's recommended tree list, and may be in a different location as approved by the city.

18.13.055 - Landscape buffering standards.

A. Landscape buffers shall be in compliance with the below referenced table:

Table 1- Landscape Buffers

Abutting zone 3	Resid	ential	Commercial		Busine.	ss Park	Industrial	
Uses on Site U	Not Separated by a Street	Separated by a Street	Not Separated by a Street	Separated by a Street	Not Separated by a Street	Separated by a Street	Not Separated by a Street	Separated by a Street
Residential	5′ L1	5′ L1	10′ L3	10′ L2	10′ L2	10′ L2	10' L2 w/F2 Fence	10′ L3
Commercial	10′ L3	5′ L2	5′ L1	5′ L2	5′ L2	5′ L2	10′ L3	10′ L2
Industrial	10' L2 w/F2 Fence	L2	L3	L2	10′ L3	L2	5′ L2	5′ L1

B. Landscaping and Screening Design Standards.

- 1. L1, General Landscaping.
 - a. Intent. The L1 standard is intended to be used where distance is the principal means of separating uses or development, and landscaping enhances the area between them. The L1 standard consists principally of groundcover plants; trees and high and low shrubs also are required.
 - b. Required Materials. There are two ways to provide trees and shrubs to comply with an L1 standard. Shrubs and trees may be grouped. Groundcover plants, grass lawn, or approved flowers must fully cover the landscaped area not in shrubs and trees.

2. L2, Low Screen.

- a. The standard is applied where a low level of screening sufficiently reduces the impact of a use or development, or where visibility between areas is more important than a greater visual screen.
- b. Required Materials. The L2 standard requires enough low shrubs to form a continuous screen three feet high and ninety-five percent opaque year-round. In addition, one tree is required per thirty lineal feet of landscaped area, or as appropriate to provide a tree canopy over the landscaped area. Groundcover plants must fully cover the remainder of the landscaped area. A three-foot high masonry wall or fence at an F2 standard may be substituted for shrubs, but the trees and groundcover plants are still required.

3. L3, High Screen.

- a. The L3 standard provides physical and visual separation between uses or development principally using screening. It is used where such separation is warranted by a proposed development, notwithstanding loss of direct views.
- b. Required Materials. The L3 standard requires enough high shrubs to form a screen six feet high and ninety-five percent opaque year-round. In addition, one tree is required per thirty lineal feet of landscaped area, or as appropriate to provide a tree canopy over the landscaped area. Groundcover plants must fully cover the remainder of the landscaped area. A six-foot high wall or fence that complies with an F1 or F2 standard may be substituted for shrubs, but the trees and groundcover plants are still required. When applied along street lot lines, the screen or wall is to be placed along the interior side of the landscaped area.

4. Fences.

a. F1, Partially Sight-Obscuring Fence.

- i. Intent. The F1 fence standard provides partial visual separation. The standard is applied where a proposed use or development has little impact, or where visibility between areas is more important than a total visual screen.
- ii. Required Materials. A fence or wall that complies with the F1 standard shall be six feet high, and at least fifty percent sight-obscuring. Fences may be made of wood, metal, bricks, masonry, or other permanent materials.
- b. F2, Fully Sight-Obscuring Fence.
 - i. Intent. The F2 fence standard provides visual separation where complete screening is needed to protect abutting uses, and landscaping alone cannot provide that separation.
 - ii. Required Materials. A fence or wall that complies with the F2 standard shall be six feet high, and one hundred percent sight obscuring. Fences may be made of wood, metal, bricks, masonry or other permanent materials.
- 5. The applicant may provide landscaping and screening that exceeds the standards in this chapter provided:
 - a. A fence or wall (or a combination of a berm and fence or wall), may not exceed a height of six feet above the finished grade at the base of the fence or wall (or at the base of a berm, if combined with one), unless the approval authority finds additional height is necessary to mitigate potential adverse effects of the proposed use, or other uses in the vicinity; and landscaping and screening shall not create vision clearance hazards.
 - b. The Community Development Director may approve use of existing vegetation to fulfill landscaping and screening requirements of this chapter, if that existing landscaping provides at least an equivalent level of screening as the standard required for the development in question.
 - c. Required landscaping and screening shall be located on the perimeter of a lot or parcel. Required landscaping and screening shall not be located on a public right-of-way or private street easement.

18.13.060 - Parking areas.

- A. Parking areas are to be landscaped at all perimeters.
- All parking areas shall provide interior landscaping for shade and visual relief.
- C. Parking lots shall have a minimum ratio of one tree per six double-loaded stalls or one tree per three single-loaded stalls (See Figure 18.13-1).





Figure 18.13-1 Parking Lot Planting Islands

- D. Planter strips (medians) and tree wells shall be used within parking areas and around the perimeter to accommodate trees, shrubs and groundcover.
- E. Planter areas shall provide a five-foot minimum width of clear planting space.
- F. Wheel stops should be used adjacent to tree wells and planter areas to protect landscaping from car overhangs.
- G. Curbed planting areas shall be provided at the end of each parking aisle to protect parked vehicles.
- H. No more than fifteen parking spaces shall be located in a row without a landscaped divider strip (See Figure 18.13-2).

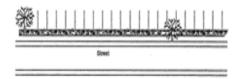


Figure 18.13-2 Parking Lot Landscape Divider Strip

18.13.070 - Assurance device.

In appropriate circumstances, the city may require a reasonable performance of maintenance assurance device, in a form acceptable to the finance department, to assure compliance with the provisions of this chapter and the approved landscaping plan.

Chapter 18.17 - SUPPLEMENTAL DEVELOPMENT STANDARDS

18.17.050 - Fences and walls.

- A. Purpose. The purpose of this section is to provide minimum regulations for fences and masonry walls, with the desired objectives of privacy and security for residents, and safety for motorists and pedestrians using the streets and sidewalks.
- B. Permits. If a fence or wall is over six feet high then a building permit will be required, and the fencing/wall must meet required setbacks.
- C. Height and Location.
 - 1. Fences/walls not more than six feet in height may be maintained along the side yard or rear lot lines fully within the property; provided, that such wall or fence does not extend into the front yard area. The height of the fence/wall shall be measured from the finished grade.
 - 2. A fence/wall shall not exceed 42 inches high in the front yard. The front yard area is the distance between the front property line and the nearest point of the building specified in the zone districts under this title
- D. Access. No fence/wall shall be constructed so as to:
 - 1. Block or restrict vehicular access to a dedicated alley, access or way, or
 - 2. Create a traffic hazard by impairing or obstructing vision clearance from any driveway, alley, or access.
- E. Prohibited Materials. Fiberglass sheeting, barbed wire, razor ribbon or other similar temporary material shall not be permitted as a fencing or wall material, unless otherwise allowed in commercial and industrial zones.
- F. Temporary Fences. Vacant property and property under construction may be fenced with a maximum six-foot high fence.
- G. Agriculture/Ranching (A/R) Exception. Barbed wire and electric fences shall be permitted on land classified A/R. All electric fences in such instances shall be clearly identified. Maintenance, repair and replacement of existing fences shall be governed by state law.
- H Security fencing may be permitted with the following limitations:
 - The security fencing shall consist of not more than four strands of barbed wire located on the top of a six-foot high fence; and
 - 2. The security fencing shall be associated with a commercial or industrial development.

18.17.060 - Retaining walls.

- A. Permits required. Building permits are required for retaining walls over 4'-0" in height, and for retaining walls that support additional weight (e.g. steep slopes, buildings, parking areas). Retaining walls are measured from the bottom of the footing to the top of the wall.
- B. Drainage required behind retaining wall to relieve build-up of water pressure.
- C. Exterior Facing Retaining Walls are those walls that are supporting fill. The exposed side is facing the neighboring property or right-of-way and the fill side is within the subject property. (Refer to Figure 18.17.060 1 Exterior Facing Retaining Walls).
 - a. When fence is atop the retaining wall, then the total height of wall and fence shall not exceed 42" (front yard) or 6'-0" (side and rear yards), or setback a distance of one foot for every foot in height of fence in excess of allowed height.
 - b. When retaining wall is over 30" above grade, then guards are required if on the property line.
 - c. Retaining walls over 6'-0" in height will be subject to Design Review approval.

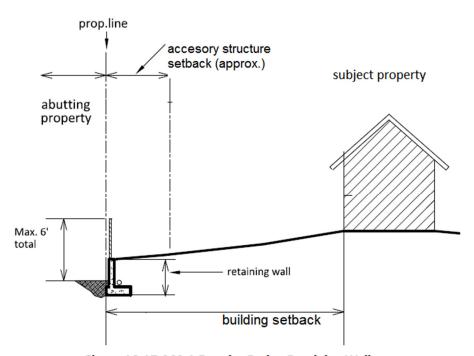


Figure 18.17.060-1 Exterior Facing Retaining Wall

- D. Interior Facing Retaining Walls are those walls that are supporting cuts. The fill side of the retaining wall is facing the neighboring property and the exposed side is facing the subject property. (Refer to Figure 18.17.060 2 Interior Facing Retaining Walls)
 - a. When fence is atop the retaining wall, then the total height of fence shall not exceed 42" (front) or 6'-0" (side and rear) depending on location, unless fence meets setbacks.
 - b. When retaining wall is over 30" above grade, then guards are required if on the property line.

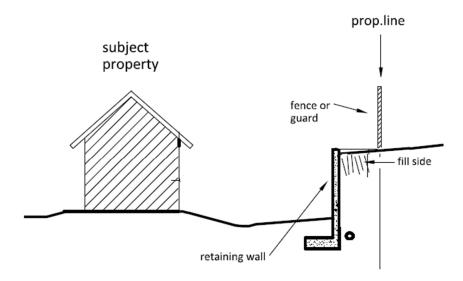


Figure 18.17.060-2 Interior Facing Retaining Wall

Chapter 18.51 - COMPREHENSIVE PLAN AND ZONING AMENDMENTS Sections:

18.51.010 - Application for amendments to comprehensive plan.

Any interested person, including applicants, citizens, planning commission, city council, city staff, and other agencies, may submit an application in the month of January each year for a comprehensive plan amendment. The application shall specify:

- A. A detailed statement of what is proposed and why;
- B. A statement of the anticipated impacts of the change, including the geographic area affected, and issues presented by the proposed change;
- An explanation of why the current comprehensive plan is deficient or should not continue in effect;
- D. A statement of how the proposed amendment complies with and promotes the goals and specific requirements of the growth management act;
- E. A statement of what changes, if any, would be required in functional plans (i.e., the city's water, sewer, stormwater or shoreline plans) if the proposed amendment is adopted;
- F. A statement of what capital improvements, if any, would be needed to support the proposed change which will affect the capital facilities plans of the city;
- G. A statement of what other changes, if any, are required in other city or county codes, plans, or regulations to implement the proposed change; and
- H. The application shall include an environmental checklist in accordance with the State Environment Policy Act (SEPA).

18.51.020 - Application review process for comprehensive plan.

The comprehensive plan shall be reviewed once a year as a Type IV legislative process, and in accordance with RCW 35A.63.070—073, unless there is an emergency, with the following procedure:

- A. In the months of November and December, city staff and applicants shall complete preapplication meetings;
- B. In the month of January of each year, applicants shall submit an application form containing all of the information required by Section 18.51.010 of this chapter;
- C. The city may take as much as sixty days from the closing of the application period (January thirty-first) to complete the initial review of proposals. Environmental determination requirements associated with an application may lengthen this period. If no amendments are received, the chairman of the planning commission shall so report to the mayor and city council, and the annual review of the comprehensive plan shall be considered completed.

18.51.025 – Zoning text and map amendments.

- A. Amendments to the zoning code text or other development regulations shall follow procedures for a Type IV legislative process.
- B. Requests for zoning map amendments shall follow procedures for a Type III decision, and include the following information with an application:
 - 1. An application form indicating the applicant(s), application date, property information (including address, size, zoning, and current use), specific map amendment request, and other pertinent information.
 - 2. Narrative that addresses the following criteria:
 - a. The map amendment shall be consistent with the policies and provisions of the comprehensive plan including the comprehensive plan map:
 - b. The amendment shall be compatible with the uses and zoning of the adjacent properties and surrounding areas;
 - c. The amendment is warranted due to changed circumstances, error, or because of a demonstrated need for additional property in the proposed zoning district;

- d. The subject property is suitable for development in conformance with zoning standards under the proposed zoning district;
- e. Adequate public facilities and services are likely to be available to serve the development allowed by the proposed zone;
- f. Specific information about the intended use and development of the property.

18.51.030 - Evaluation Criteria.

For consideration of any proposed amendment to either the comprehensive plan, zoning code text, or development regulations, the planning department shall prepare and submit to the planning commission a staff report which evaluates the following:

- A. Impact upon the City of Camas comprehensive plan and zoning code;
- B. Impact upon surrounding properties, if applicable;
- C. Alternatives to the proposed amendment; and
- D. Relevant code citations and other adopted documents that may be affected by the proposed change.

The report shall include a copy of the application for each proposed amendment, any written comments on the proposals received by the department, and shall contain the department's recommendation on adoption, rejection or deferral of each proposed change; and the SEPA checklist with the determination.

18.51.050 - Council consideration and decision.

Subsequent to planning commission review and recommendation, the city council shall consider each request for an amendment to the comprehensive plan or zoning code at a public meeting, at which time the applicant will be allowed to make a presentation. Any person submitting a written comment on the proposed change shall also be allowed an opportunity to make a responsive oral presentation. Such opportunities for oral presentation shall be subject to reasonable time limitations established by the council.

- A. At minimum, the criteria the city council shall use to make a decision on a proposed amendment are as follows:
 - 1. The application and criteria established therein;
 - 2. The staff report and recommendation;
 - 3. The planning commission recommendation;
 - 4. The public interest.
- B. The city council shall make a decision by motion, resolution, or ordinance as appropriate. The city council decision on a planning commission recommendation following a public hearing shall include one of the following actions:
 - 1. Approve as recommended:
 - 2. Approve with additional conditions;
 - 3. Modify, with or without the applicant's concurrence;
 - 4. Deny (resubmittal is not allowed until the next year for comprehensive plan amendments):
 - 5. Remand the proposal back to the planning commission for further proceedings.

Attachment 3

Sarah Fox

From: Shawn < shawnhigh@hotmail.com>
Sent: Sunday, May 07, 2017 5:59 PM

To: Sarah Fox

Subject:Zoning dog trainingAttachments:2015-04.pdf

Hi Sarah, I've spent some time looking up other cities zoning amendments for changes in code and found a couple examples and ideas.

The attachment is from Escondido, CA and refers to dog boarding but had (indoor boarding only). Also saw the sentance elsewhere, "The overnight boarding of pet animals may be permitted if it is an incidental use the of business." I'm also still looking at the residental and multi-family uses Table 2 and wondering if training facility could be included under private school including animals and sports. I'd like to submit a letter for the May 16th zone review to better clarify what I'm looking for in growing High Expectations Dog Training in Camas.

As a side note I read up on the County Historic Preservation Commission and got some info from the owner this last week.

Thanks again for your time and please let me know any feedback you have. Hope you had fun outside this weekend.

Thank you Shawn High 503-880-0291

ORDINANCE NO. 2015-04

AN ORDINANCE OF THE CITY COUNCIL OF THE CITY OF ESCONDIDO, CALIFORNIA, AMENDING ARTICLE 26 OF THE ESCONDIDO ZONING CODE PERTAINING TO DOG BOARDING WITHIN THE M-1 AND M-2 ZONES

Planning Case No. AZ14-0003

The City Council of the City of Escondido, California, DOES HEREBY ORDAIN as follows:

SECTION 1. That proper notices of a public hearing have been given and public hearings have been held before the Planning Commission and City Council on this issue:

SECTION 2. That the City Council has determined that this Zoning Code Amendment is exempt from the California Environmental Quality Act ("CEQA") in conformance with Section 15061(b)(3) "General Rule" and finds that no significant environmental impact will result from approving this code amendment.

SECTION 3. That upon consideration of the staff report; Planning Commission recommendation; Factors to be Considered, attached as Exhibit "A" to this Ordinance and incorporated by this reference; and all public testimony presented at the hearing held on this project, this City Council finds the Zoning Code Amendment to be consistent with the General Plan and all applicable specific plans of the City of Escondido.

SECTION 4. That Article 26 of the Zoning Code, Table 26-564 "Permitted and Conditionally Permitted Principal Uses" is amended to include the following use/language:

Use Title	I-O	M-1	M-2	I-P
Dog and Cat Boarding (indoor boarding only). Dog training, feeding and care, animal grooming and 'dog daycare' also allowed. Does not include *dog shelters, animal sales or breeding.		С	С	
*(Dog shelters generally means an establishment, especially one supported by charitable contributions, that provides a temporary home for dogs, cats, and other animals that are offered for adoption).				

SECTION 5. SEPARABILITY. If any section, subsection sentence, clause, phrase or portion of this ordinance is held invalid or unconstitutional for any reason by any court of competent jurisdiction, such portion shall be deemed a separate, distinct and independent provision and such holding shall not affect the validity of the remaining portions.

SECTION 6. That as of the effective date of this ordinance, all ordinances or parts of ordinances in conflict herewith are hereby repealed.

SECTION 7. That the City Clerk is hereby directed to certify to the passage of this ordinance and to cause the same or a summary to be published one time within 15 days of its passage in a newspaper of general circulation, printed and published in the County and circulated in the City of Escondido

Ordinance No. 2015-04
Exhibit "A"
Page 1 of 1

EXHIBIT "A"

FACTORS TO BE CONSIDERED AZ14-0003

Zoning Code Amendment

- 1. The public health, safety and welfare would not be adversely affected by the proposed Zoning Code Amendment, because dog boarding and care already is allowed within the M-1 and M-2 zone in association with an animal hospital/veterinarian office as an accessory use. The amendment would now allow dog boarding and care as a primary use within the M-1 and M-2 zone through the Conditional Use Permit process. Each request would be evaluated on a case-by-case basis through the CUP process to ensure the public health, safety and welfare would not be adversely affected, and appropriate conditions applied as necessary.
- 2. The proposed Zoning Code Amendment would not be detrimental to surrounding properties because the zoning category is not being changed. The property involved would be suitable for the uses permitted by the proposed zone because dog boarding already is allowed as an incidental use within the M-1 and M-2 zones. The request now would allow dog boarding as primary use within the M-1 and M-2 zones where more intensive indoor and outdoor uses are directed and allowed. Dog boarding would require a discretionary Conditional Use Permit to be approved to ensure compatibility with adjacent properties.
- 3. The proposed amendment to allow the boarding of dogs and cats within the M-1 and M-2 zone would be consistent with the goals and policies of the General Plan because it would not diminish the Quality-of-Life Standards of the General Plan, nor adversely impact the community health or natural resources. The proposal would be consistent with the General Plan Economic Prosperity Goals that encourage a wide range of businesses that create and sustain a strong economic base and provide for the full employment of a diverse set of skills. Dog Boarding would provide a needed service for Escondido residents.
- 4. There are no Specific Plans that would be affected by the proposed code amendment.

PASSED, ADOPTED AND APPROVED by the City Council of the City of Escondido at a regular meeting thereof this 4th day of March, 2015 by the following vote to wit:

AYES: Councilmembers: DIAZ, GALLO, MASSON, MORASCO, ABED

NOES : Councilmembers: NONE

ABSENT : Councilmembers: NONE

APPROVED:

SAM ABED, Mayor of the City of Escondido, California

am alled

ATTEST:

Diane Hawever

DIANE HALVERSON, City Clerk of the City of Escondido, California

STATE OF CALIFORNIA) COUNTY OF SAN DIEGO : ss. CITY OF ESCONDIDO)

I, DIANE HALVERSON, City Clerk of the City of Escondido, hereby certify that the foregoing ORDINANCE NO. 2015-04 passed at a regular meeting of the City Council of the City of Escondido held on the 4th day of March, 2015, after having been read at the regular meeting of said City Council held on the 4th day of February, 2015.

DIANE HALVERSON, City Clerk of the

Halverson

City of Escondido, California

ORDINANCE NO. 2015-04

Dear Planning Commission,

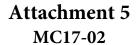
I Shawn High and Katie High, as Camas residents, approve and look forward to the zoning revisions proposed involving dog training and kenneling. As a Camas business, High Expectations Dog Training, we have seen excellent growth serving city residents and see much opportunity in expanding our business in both current services, additional employees and expanded services. The need for an expanded dog training school we feel is needed. We look forward to serving the community in a location that is both convenient for our clients and a positive addition to the local community. I understand the difficulties in classifying and defining zoning terms to continue the quality of life for Camas residents while providing business opportunities that our citizens require. We want to thank the planning and development department for their time and extensive knowledge in getting these proposals to you, especially all the work Sarah Fox has provided. Thank you for your consideration.

Shawn High

Katie High

640 NW 10th ave

Camas, WA 98607





1806 SE 202nd Avenue Camas, Washington 98607

June 09, 2017

To: City of Camas Community Development

Re: Title 18 Code Changes – 18.09 Density and Dimensions

To Planning Commission and Staff,

We are providing comments for the upcoming Planning Commission hearing to be held on June 20th, 2017.

We have discussed changing aspects of the Building Height code with City management. We have been advised that this Title 18 code change review is the time to request this code revision:

18.09.050 – Table 3 – Density and dimensions for multifamily residential zones

MF-18 Maximum building height (feet): 45 50 Note 2

Note 2 [for MF-18 height]: Maximum building height: <u>Four stories</u>, <u>or</u> three stories and a basement but not to exceed height listed above.

These changes will support a wider variety of housing options, as envisioned by the current Comprehensive Plan and the Mayor's office.

There is demand for larger structures with community rooms by the growing market segments 55+, young professionals and single parents. Smaller units, with views, elevator access, nicer amenities and security are in demand causing these groups to leave the Camas area as this housing option does not exist. A minimum four story building can begin to cover the cost of an elevator, which allows older tenants or guests, and those with physical impairments, to access housing options beyond the first floor. Thus a four story structure with elevator service would provide equal opportunity access to all floors for all ages and disabilities.

More stories also allow for smaller more versatile footprints to achieve density while navigating critical areas and reducing impervious surface.

The current height of 45 feet allows for 4 stories, however the demand for higher ceilings 9 and 10 feet to allow more light should also be accommodated requiring 50 feet. Please see attachments.

Thank you.

Sincerely,

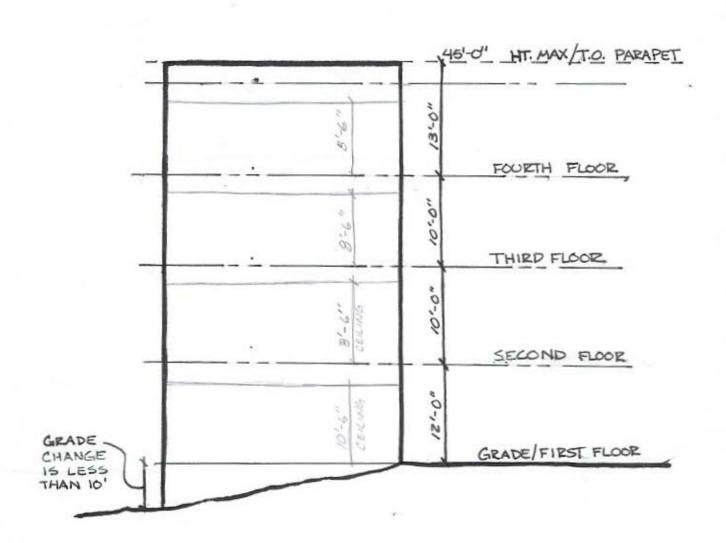
Mulanie Poe, Project Manager

Torvale, LLC

melanie.apc@comcast.net

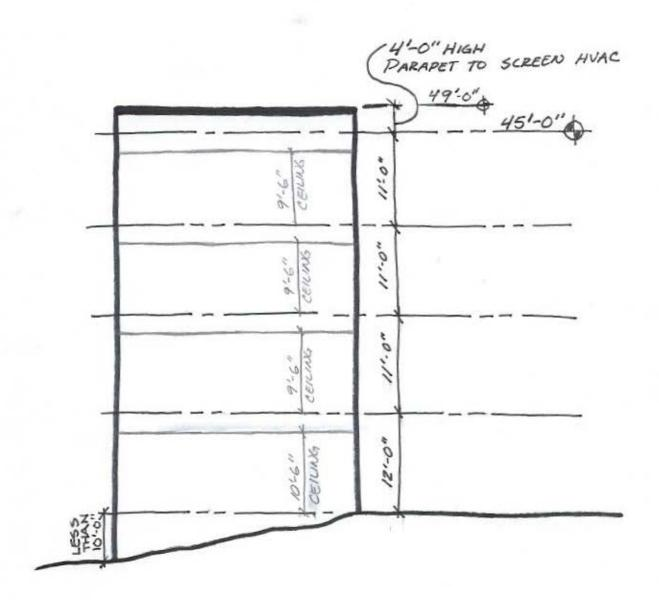
360-947-0347

Attachments (2)



FOUR STORIES UNDER 45'-0" (current code height)

ANTOINETTE LETTIERE STATE OF WASHINGTON



FOUR STORIES UNDER 50'-0" (proposed code height)

REGISTERED ARCHITECT

ANTONETTE LETTIERE
STATE OF WASHINGTON

From: Melanie Poe

To: <u>Community Development Email</u>

Subject: Comment for Title 18 Code Changes, Planning Commission Hearing to be held June 20, 2017

Date: Friday, June 09, 2017 4:45:20 PM

Attachments: 170609 Title 18 Code Change Comment.pdf

To Camas Community Development,

Attached please find a comment for Planning Commission hearing to be held on June 20 2017.

Please consider and include comment as part of record of proposed Title 18 code changes.

Thank you.

Best wishes,

Melanie Poe Project Planner 360-947-0347 From: Melanie Poe <melanie.apc@comcast.net>

Sent: Friday, June 16, 2017 1:00 PM
To: Robert Maul; Sarah Fox

Subject: Re: Question re: Title 18 Code Changes

Hi Sarah,

Based on our conversation today, maybe this suggestion would work:

Change Note 10 to say that uses would be permitted upon approval of a master plan process and development agreement.

Just my two cents:)

Melanie Poe Project Planner 360-947-0347 melanie.apc@comcast.net

> On Jun 14, 2017, at 4:25 PM, Melanie Poe <melanie.apc@comcast.net> wrote:

> Oh, and here is a copy of the table for your reference...

> Melanie Poe

> Project Planner

> 360-947-0347

> melanie.apc@comcast.net

> <Title 18 - Residential in RC w Note 10 references highlighted.pdf>

>> On Jun 14, 2017, at 4:24 PM, Melanie Poe <melanie.apc@comcast.net> wrote:

>>

>> Hi Robert and Sarah,

>>

>> I have a question about the proposed Code Changes that will be reviewed in the June 20 hearing.

>>

>> Note 10 of Table 1 - Commercial and Industrial land uses (18.07.030) states that residential will be allowed in certain commercial zones as approved through a MXPD overlay zone.

>>

>> Is this referring to the 18.22 overlay zone that is now defunct? Or can it be construed to mean some other mixed use/master plan review process?

>>

>> Just want to make sure there is an avenue for such a review.

>>

>> Thanks!

>>

>> Melanie Poe

>> Project Planner

>> 360-947-0347

>> melanie.apc@comcast.net

>>

>

Residential Uses									
Adult family home	С	Р	Р	Х	Р	Х	Х	Х	Х
Assisted living	С	Р	Р	Х	Р	Χ	Х	Х	Х
Bed and breakfast	Р	Р	Р	Х	Р	Х	Х	Х	Х
Designated manufactured home	Х	Х	Х	Х	Р	Х	Х	Х	Х
Duplex or two-family dwelling	Х	C/P 7	X	Х	Р	Х	X	Х	Х
Group home	С	Р	Р	Х	Р	Х	Х	Х	Х
Home occupation	Р	Р	Р	Х	Р	Х	Х	Х	Х
Housing for the disabled	Р	Р	Р	Х	Р	Х	Х	Х	Х
Apartments, row houses, multifamily development	Х	Р	Х	Х	<u>P-C</u>	Х	Х	Х	Х
Residence accessory to and connected with a business	Р	Р	Р	Х	Р	Х	Х	Х	Х
Single-family attached (e.g. rowhouses)	×	C/P 7	X	X	Þ	X	X	×	×
Single-family dwelling	Х	<u>C/P</u> <u>7</u> X	Х	Х	Р	Х	Х	Х	Х
Residential Uses in Commercial and Industrial Zones									
Adult family home	€	P	P	X	P	X	X	X	X
Assisted living	€	Þ	Þ	X/P 10	P	×	X	×	X
Bed and breakfast	P	P	P	X	P	X	X	X	X
Designated manufactured home	X	X	X	X	P	X	X	X	X
Duplex or two family dwelling	X	C/P	X	×	Þ	X	X	X	X
Group home	E	P	P	X	Þ	X	X	X	X
Home occupation	Þ	P	P	X/P 10	Ð	×	X	X	X
Housing for the disabled	Þ	Þ	Þ	X/P	P	X	X	×	X
Apartment, multifamily development	×	C/P ₹	X/P	X/P	P	X	X	×	×
Residence accessory to and connected with a business	Þ	Þ	Þ	X/P	Þ	X	X	×	X
Single-family dwelling	×	X	×	X	P	X	X	X	X
Communication, Utilities and Facilities		1					1		
Electrical vehicle infrastructure	Р	Р	Р	Р	Р	Р	Р	Р	Р
Major telecommunication facility 6	X	X	X	X	X	X	X	X	E
Minor telecommunication facility	P	P	P	P	P	P	P	C	P
Wireless communications facility-3,6		_	Re	efer to	Chapt	ter 18.	.35		_
,	XCCPCPPP								
Facilities, minor public	Р	Р	Р	Р	С	Р	Р	С	Р
Facility, essential ⁶	Х	Х	С	С	С	С	Р	С	С
Railroad tracks and facilities ⁶	С	Х	С	С	С	Х	Х	С	С
Temporary Uses	1	<u>'</u>					<u> </u>	·	
Temporary sales office for a development ⁴	Т	Т	Т	Т	Т	Т	Т	Т	Т

Commented [SF1]: This section was intended to replace the previous "Residential Uses" section of the table when Footnote 10 was added with amendments to a (now repealed) MXPD zone. This section should be repealed as the previous section accurately reflects the current codes.

Notes:


^{1.} See CMC Chapter 5.36 Sexually Oriented Businesses for additional regulations for siting sexually oriented business facilities


^{2.} Similar uses are permitted in the zone district only at the discretion of the community development director or designee.

- 3. See CMC Chapter 18.35 "Telecommunication Ordinance" for wireless communication uses permitted according to the zone district. Reserved.
- 4. See CMC Chapter 18.47 "Temporary Uses" for additional regulations.
- 5. See secondary use provisions of LI/BP zone.
- 6. See CMC Chapter 18.19 "Design Review" for additional regulations. CMC Chapter 18.19 is not applicable to development in the LI/BP zone.
- 7. Residential uses may be outright permitted if part of a mixed use building, where residential use is not located on the ground level; otherwise it shall be a conditional use.
- 8. If grocery store is less than one hundred thousand square feet then use is outright permitted. If one hundred thousand square feet or over then a conditional use permit is required.
- 9. A. Must be sited a minimum one thousand feet of the perimeter of the grounds of any elementary or secondary school, playground, recreation center or facility, child care center, public park, public transit center, or library, or game arcade to which is not restricted to persons twenty-one years or older as defined in WAC 314-55-010 on June 20, 2015;
- B. The business shall post clear signage in a conspicuous location near each public entrance stating no person under the age of twenty-one may enter the premises; and
- C. No smoke shop/head shop subject to this note shall be located within five miles of an existing lawfully established smoke shop/head shop. All measurements under (A) and (C) shall be measured from the nearest property line of the property on which the use is proposed to the nearest property line of an existing business utilizing Clark County GIS.
- 10. Allowed as approved in a mixed use planned development (MXPD) overlay area. Conditional use permit is required if facilities for kennels are proposed outdoors.

Attachment 8 - Melanie Poe

Proposed Building Height






historic

Modern technology has allowed building design to change by allowing better environmental control through operable windows and passive heating and cooling systems.

Ceiling heights play a critical role in how a space is perceived as well as how the temperature and air flow are regulated. We would like to propose higher ceilings not only for a better quality of living but to also encourage people to feel at home in our projects.




inspiration

By increasing the allowable height we can provide better amenities such as elevators, more community space, as well as having better views of the area while incorporating natural daylighting. The designs would also be in better proportion to the surrounding natural resources while creating a smaller building footprint. Our hope is to encourage all ages to feel at home in all of our projects while providing access to the natural scenery of our sites.

















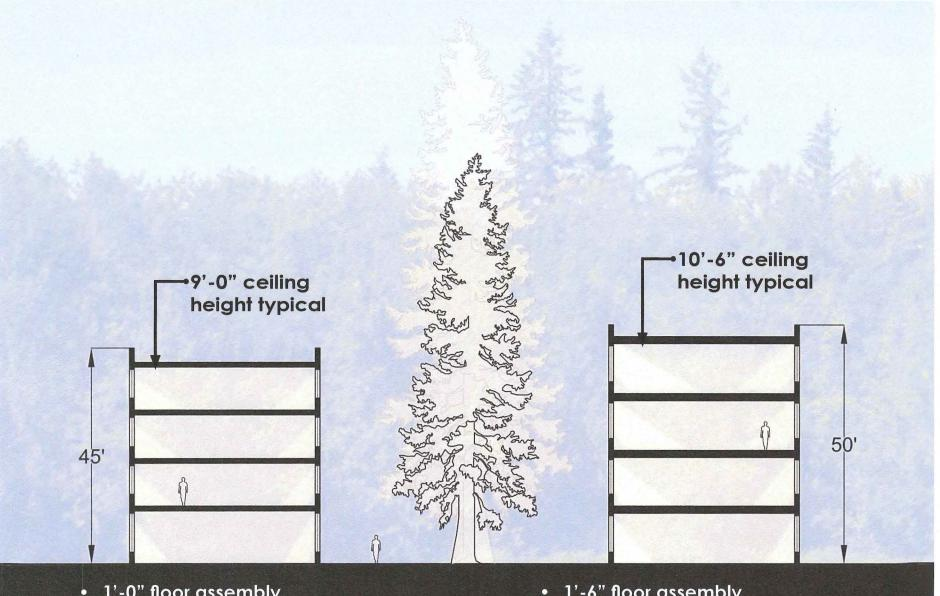
higher ceilings -

With the option of creating larger ceiling heights we can incorporate bigger windows for passive heating and cooling systems that can reduce a buildings energy use by up to 30%. This also allows tenants access to better views of nature which has been shown to improve overall quality of life.



·lower ceilings

With lower ceiling heights we will need to use smaller windows that capture less daylight. This will make the building more reliant on energy use and in doing so will give it a larger carbon footprint.



- 1'-0" floor assembly
- assumes 16'-0" beam spans
- smaller spaces

- 1'-6" floor assembly
- assumes 23'-0" beam spans
- larger windows to allow more daylight
- open floor plans

18.07.030 - Table 1 - Commercial and Industrial Land Uses

Note 10 [for residential uses in certain commercial zones]:
Allowed as approved in a mixed use planned development
(MXPD) overlay area master plan with development agreement.



STAFF REPORT MINOR AMENDMENTS TO TITLE 18 ZONING CAMAS MUNICIPAL CODE

File# MC17-02

To: Bryan Beel, Chair

Planning Commission

FROM: Sarah Fox, Senior Planner

DATE: June 7, 2017

Summary

As part of our periodic code update, the proposed minor amendments to Title 18 Zoning of the Camas Municipal Code (CMC) include updates to clarify sections that may have been challenging to administer since the past review cycle, new additions and corrections or typos.

Staff developed a schedule to amend Title 18 in two parts, to include setting aside some chapters from this year's review, in order to develop them more fully in committees before moving them forward for adoption. Please refer to Table 1 at the end of this report for a tentative schedule for this year's updates to Title 18 zoning.

The first round of amendments will be focused in the following Chapters:

- 18.03 Definitions
- 18.05 Zoning Map
- 18.07 Use Authorization
- 18.09 Density & Dimensions
- 18.11 Parking
- 18.13 Landscaping
- 18.17 Supplemental Development Standards
- 18.51 Comprehensive Plan and Zoning Amendments

The proposed CMC amendments are provided with two attachments: Attachment 1 shows the draft changes as strike-through text or underlined. Attachment 2 provides the amendments without any mark-ups.

The following is a brief description of the proposed amendments within the following chapters of Title 18:

18.03 Definitions

There has been a rising interest for the establishment of food carts in Camas, and staff has responded to dozens of phone calls over the past few years. The proposed changes to the definition for food carts (page 3) provides a little more clarity as to where a food cart is allowed to be located (e.g. private property versus public streets).

Also, the city received an email from Shawn High, which opens the dialogue on the city's policies for dog training and dog boarding (Attachment 3 and 3a). At present, this use is not outright allowed in any zone. A conditional use permit is required in Regional Commercial and Business Park Zones. A new definition for dog boarding and training is proposed (page 4) and a corresponding change to the permitted zones. In response to the discussion before the Commission on this item, Staff modified both the proposed definition, and the permit process. The proposal is to allow boarding outright if entirely indoors, and require a conditional use permit if any boarding were to occur outdoors.

The definition of "Developed Acreage" was amended to include the term "net", which corresponds to proposals within the density and dimension tables of Chapter 18.09 and will be consistent with the county's buildable lands reporting.

There are proposals to remove several figures within the "Definitions for development terms" section, (18.03.040), due to the fact that they are difficult to read, or they conflict with other text in CMC. The image for Irregular Lots at Figure 18.03-6 will be replaced with a more accurate version, while Figure 18.03-8 (1 of 2) will be repealed.

18.05 Zoning Map

The proposed amendments to this chapter include adding a process for the public to propose zoning code text amendments. The amendments include removing zoning and comprehensive plan designations from the table at Section 18.05.020 – Districts designated, which were repealed during the Camas 2035 Comprehensive Plan update in 2016, and were inadvertently not amended within this chapter of code.

18.07 Use Authorization

The Commercial and Industrial table at Section 18.07.030 includes amendments to the following land uses:

Land Uses	Staff Notes
Animal kennel, commercial boarding	To allow the use as "P" in RC, BP, LI, and HI zones
Remove "cart vendors"	The use is undefined and easily confused with "food carts"
Remove "video rental store"	The term "video" is outdated.
Amend title of "Food delivery"	Include the title of "Food Cart"
Repeal duplicative Residential Uses	There are two sets of residential uses in the table.

Within the Residential and Multifamily Zone table at Section 18.07.040, there are only two modifications proposed---add an incidental use for animal training and distinguish "duplex" from other "single family attached" uses.

The proposed amendment to the Park and Open Space land use table at Section 18.07.050 is for discussion purposes. The first is to discuss if food carts should be allowed

by right if added as a specific permitted use in commercial zones. When not listed within other use authorization tables, then the use is generally considered prohibited.

18.09 Density and Dimensions

Commercial and Industrial Zones. Staff proposes to eliminate Footnote 1 from Table 1, 18.09.030 for Commercial and Industrial Zones, as it is a note that tells the reader that there isn't a standard. The footnote will be replaced with "none", in the body of the table.

Also within this table, staff proposed setbacks similar to residential setbacks within the Mixed Use (MX) zone given that both areas of the city that are zoned MX are primarily developed residentially. The current lack of setback standards might detrimentally effect an adjacent residential property if a new structure were built with a zero lot line with no limits to lot coverage. The development of design standards for the Mixed Use Zone and corresponding chapter (Chapter 18.24) will be the subject of future focused work by staff in coordination with the city's Design Review Committee. For these reasons, the proposed amendments are considered more of a placeholder.

Single Family Zones. Changes to this table include removing zones that were repealed during the comprehensive plan update last year. It also proposes creating two tables given that setbacks are based on lot sizes, not zones. The layout of the current table, is confusing to most, as it appears to line up with the columns for zones.

Staff is also proposing to amend the density standards to correspond with buildable lands data, as it is calculated by net buildable acreage, not gross acreage. This may also assist those that are contemplating development of their properties to begin with a more realistic number of new lots.

Multi Family Zones. The amendments to this table relate to those changes adopted with Title 17 in relation to building envelopes being a minimum size of 20 feet by 40 feet. There isn't a maximum lot size in this zone as multifamily developments include apartments and other such large structures.

18.11 Parking

The proposed amendments to this chapter will satisfy a recurring question that staff responds to in reference to the size of parking stalls.

18.13 Landscaping

The specifics as to the distance of planting a tree when there is an overhead power line are based on industry best practices. These details and other similar planting details are typically not shown on the preliminary land use drawings, and are refined later with the final plat or final civil engineering submittals. The zoning regulation should state the requirements for including a street tree or other landscaping in the site plan, but the specific species, depth of planting, or spacing should be in the engineering manual. For these reasons, the standards that are proposed to be repealed from this chapter are already (appropriately) found within the Camas Design Standards Manual.

The other proposed modification to this chapter is to add back the landscape buffering standards that were within the city's (now repealed) Mixed Use Planned Development ordinance. As landscaping is primarily a requirement for commercial and industrial developments, a clear standard as to the type of landscaping that is expected when the development abuts a dissimilar use or zone is needed at the early planning stages.

18.17 Supplemental Development Standards

The graphics for fencing and retaining walls have been reproduced countless times from the original adoption, and are now at a point that they are almost illegible. There was also repetition throughout this section in regard to the height and dimensions of walls, along with confusing language regarding how they are measured. The graphics and text are a hybrid, of Clark County and City codes.

18.51 Comprehensive Plan and Zoning Amendments

The proposed changes to this chapter will add a process for proposing zoning code text amendments. There are also sections that will be repealed to eliminate redundancy.

Recommendation

Staff recommends that Planning Commission conduct a public hearing, accept testimony, deliberate, and make a motion to forward the amendments to Title 18 to City Council for adoption.

Table 1: <u>Draft</u> Schedule for Title 18 Zoning Amendments

itle 18 Zoning		Timeframe for Draft Amendments		
Tentative		Ad Hoc Working	No amendments	
Schedule	Minor Amendments	Groups	this year	Notes
none			18.01 General	7
June/July	18.03 Definitions			7
June/July	18.05 Zoning Map			7
June/July	18.07 Use Authorization			7
June/July	18.09 Density & Dimensions	5		1
June/July	18.11 Parking			7
June/July	18.13 Landscaping			Might be updated with Design Review.
none			18.15 Signs	7
June/July	18.17 Supplemental Design	Standards		7
none			18.18 Site Plan	1
October		18.19 Design Review		1
October		18.21 LI/BP		7
October		18.23 PRD		7
October		18.24 Mixed Use		7
November	18.25 Rowhouses			7
none			18.26 Flex Dev.	7
October	18.27 ADUs			7
October	18.29 Manufactured Home P	9 Manufactured Home Parks		7
October		18.31 Sensitive Areas		Tree Ordinances. Might also include Title 16
			18.32 Parks and	
none			Open Space	
none			Overlay	
Moratorium - work plan		18.35 Telecommunications		
none			18.37 BP zone	
			18.39 Home	
none			Occupations	
			18.41 Non-	
none			conforming	_
October	18.43 Conditional Use Permits			
October	18.45 Variances			_
October	18.47 Temporary Uses			
June/July	18.51 Comp and Zoning			

October

18.55 Procedures

